

# METOS® TURF BY PESSL INSTRUMENTS

TURNING INFORMATION INTO PROFITS

# METOS MARAGEMENT

Advanced solutions designed for sports turf, landscape, and residential lawns.







/pesslinstruments\_pi /metos\_austria





/company/pesslinstruments

www.metosturf.com



## Overview

We Understand What the Grass Needs

Benefits of METOS® TURF

Key Features of METOS® TURF

**METOS® TURF Solutions** 

**All Your Turf Grass Needs** 

Hardware Solutions

Software Solutions

API Interface to Turf Management Software Solutions

**Satisfied Customers** 

# We Understand What the Grass Needs

Bring precision to your turf management with **METOS® TURF by Pessl Instruments**. May it be turf in parks, residential lawns, golf courses, or sports fields, our solutions offer remote control over every aspect of turf care. From soil and irrigation management to fertilizers, weed, insect, and disease controls, you will have access to all important and valuable information for quick decision-making.



# Benefits of METOS® TURF by Pessl Instruments

Transform your entire turf management strategy with METOS® TURF by Pessl Instruments. From turf grass health in a local park to playing conditions of a rugby field, our systems revolutionize decision-making for turf management.

### 1. Golf Courses

- Achieve enviable playing conditions with precise irrigation and fertilization management.
- Visualize the entire course for quicker, more informed decisions on disease modeling and insect control.
- Playing conditions are always in the palm of your hand, anytime and from anywhere you are
- Enhance resource efficiency, minimizing water and energy consumption while promoting sustainable practices in golf management.



## 2. Other Sport Fields

- Strategically placed hardware installations provide real-time weather forecasts that help plan the next activity.
- Multiple data sets are accessible instantly with the TurfClimate application, ensuring on-thespot decisions.
- Data insights from IoT sensors help make informed decisions about maintenance and give data about current playing conditions.
- Playing conditions are always in the palm of your hand, anytime and from anywhere you are.

### 4. Parks

- The solutions provide comprehensive data, including salinity index, asset mapping, and more, for effective parks management.
- Monitor key variables like soil moisture, temperature, and humidity for optimal turf health.
- Make informed decisions with insights into soil nutrition, insect pressure, and spraying conditions.



## Residential Lawns

- Convenient remote monitoring and control allow homeowners to manage key aspects effortlessly.
- The solutions help save water, time, and money; irrigate the lawn only when truly necessary.



# **Key Features of METOS® TURF by Pessl Instruments**

- Provides actual weather and future weather
- Gets you an insight of water stress and turf risk stress immediately and permanently in real time
- Allows you to see disease risks before they become a problem
- You have full traceability of all work, ready for management and other reporting purposes
- See and forecast fertilizer needs before the grass even knows it
- Lets you know where your equipment is at anytime
- Save costs, save the environment with a peace of mind and no risks
- Gives you a bird's eye view of your course, lawn or park from the sky

# Weather Forecasting

In golf course, sports field, residential lawn, or park management, real-time localized forecasts are indispensable. They enable precise decision-making by providing accurate insights into immediate weather conditions, facilitating optimal irrigation, fertilization, and maintenance strategies tailored to each unique environment. This ensures proactive management, enhancing turf health, playing conditions, and overall landscape aesthetics.

#### **BENEFITS:**

- Know when to seed the turf grass
- Know when and how much to irrigate
- When to apply fertilizers and pesticides
- Monitor accurate site-specific meteorological parameters to predict playing conditions (for golf courses and other sport fields)
- Monitor accurate site-specific meteorological parameters to define opening hours and public events (for (national) parks, golf courses, and other public spaces)
- Define disease pressure, water and fertilizer needs
- Watch real-time weather to predict damaging winds
- Warn players on the course in case of nearby thunderstorms (for golf courses and other sport fields)
- Save resources, time, and money

#### **RECOMMENDED EQUIPMENT AND SUBSCRIPTIONS:**

- METOS® VWS (basic)
- nMETOS 100 (basic)
- nMETOS TURF (intermediate)
- iMETOS 3.3 (advanced)
- Subscriptions:
- Weather forecast
- Satellite Imagery



# **Irrigation Management** & Irrigation Automation

Irrigation presents an important aspect of the maintenance process on every turf grass, may it be a home lawn, sports field, or a public park. With soil moisture levels and localised weather forecasts, you can avoid over and underirrigation and resource losses. Well-planned irrigation management reduces maintenance costs, increases efficiency and makes irrigation more sustainable.

Data from METOS® equipment is pushed to TurfClimate, which can be connected with irrigation automation software to ensure the highest irrigation efficiency.

#### **BENEFITS:**

- Water savings better timing and potential reduction of water use
- Better quality of turf grass
- Saving on fertilizers
- Reducing Runoff
- Security real-time alerting on a number of parameters like broken pipes
- Save time
- Lower environmental impact less water use and groundwater contamination
- Better playability of the course (for golf and other sports fields)
- Trigger for automation can be evapotranspiration and/or soil moisture
- Understand and avoid turf stress due to multiple measurement points

#### **RECOMMENDED EQUIPMENT AND SUBSCRIPTIONS:**

- nMETOS (basic)
- METOS® VWS (basic)
- nMETOS TURF (intermediate)
- miniMETOS (intermediate)
- iMETOS 3.3 (advanced)
- SoilGuard
- Subscriptions:
  - Weather forecast
  - Satellite Imagery



# **Disease Control**

Some diseases are difficult to control and the timing of fungicide application is crucial in keeping them under control. With plant protection, including disease modelling, you avoid over-fertilization and overuse of pesticides, which keep the turf grass in perfect condition and protect the environment at the same time.

#### **AVAILABLE DISEASE MODELS FOR TURF GRASS:**

- Pythium Blight
- Dollar Spot
- Brown Patch
- Snow Mold
- Overseeding
- Anthracnose

#### **RECOMMENDED EQUIPMENT AND SUBSCRIPTIONS:**

- nMETOS TURF (intermediate)
- iMETOS 3.3 (advanced)
- Subscriptions:
- Weather forecast
- Turf disease model



11



# Pest Control

In golf courses, sports fields, residential lawns, and parks, effective insect monitoring is indispensable for maintaining lush and healthy turf grass. Timely detection of insect infestations allows for prompt and targeted interventions, preventing potential damage to the turf.

With iSCOUT® Mobile, you can take picture of the insects present in your course, park or lawn and act in a timely manner. This way both insect damage and over-fertilization can be avoided.

#### **BENEFITS:**

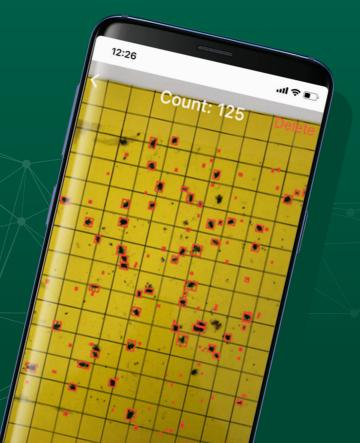
- Act before the insects cause irreparable damage
- Supporting decision on when to start spraying
- Monitor the first occurrence in the playing field, lawn, or park/flight into the playing field, lawn, or park
- Determine seasonal/yearly population dynamics thresholds for pest management strategies
- Get an overview of insects in the field/area
- Reimburse and protect biodiversity
- Determine insect species

#### LIST OF CATCHABLE PESTS:



#### **RECOMMENDED SUBSCRIPTION:**

iSCOUT® Mobile



# Spray Quality & Drift Control For Plant Protection Applications

Applicable only for parks, golf courses and other sports fields

Good distribution of plant protection products to achieve maximum biological effectiveness and minimum exposure to plant protection products for humans and the environment is important in in any golf course, sports field or park. With good spray quality monitoring, you can lower the risks of mistakes and ensure better quality at lower costs and at full traceability.

Track the distribution of equipment used, act upon current and forecasted weather conditions, know the best time for spraying, see the environmental conditions at the time of treatment and their impact on distribution quality, and more.

#### **BENEFITS:**

- Lower the risk of a mistake
- Lower the costs
- Coverage and delivery of the product to the target
- Timing on application
- Lower the impact on the environment
- Reimburse and protect biodiversity
- Avoid off-target contamination due to spray drift
- Have full traceability for executed work the authorities

#### **RECOMMENDED EQUIPMENT AND SUBSCRIPTIONS:**

- WorkTrack & WorkTrack Tag
- AOS IsoBus
- nMETOS TURF
- nMETOS 100
- Subscriptions:
- WorkTrack
- Weather Forecast

## **Asset & Equipment Tracking**

Applicable only for parks, golf courses and other sports fields

Asset & equipment tracking is made to optimize daily activities, and monitor machinery usage, work quality, assets, machinery location, and more. With knowing the exact location of working buggies, managers can track how many hours were actually spent on a particular part of the course, field or park and can adapt future activities, including when it is time for regular service and maintenance.

With an overview in the TurfClimate map, a manager can easily see where each machinery reported its last GPS position and in what state it is (moving or stationary). With assets tracking work execution is on point.

#### **BENEFITS:**

- Detailed activity report about where, when, and how many mowers, buggy or any other assets has been operational
- Current position of all active machines (buggies, sprayers, mowers etc.)
- Anytime access to the position of each piece of equipment (moveable or stationary the later for theft control)
- Optimization and enhancement of work and workforce planning, preventive maintenance, and automatic documentation
- Real-time SMS alerts and notification via APP- iOS and Android

#### **RECOMMENDED EQUIPMENT AND SUBSCRIPTIONS:**

- WorkTrack & WorkTrack Tag
- METOS® VWS or nMETOS 100
- Subscriptions:
- WorkTrack
- Weather Forecast





## Playing Conditions

Applicable only for golf courses and other sport fields

Green grass is not only a visual aspect but an indicator of good playing conditions on the course. With the lack of good irrigation, turf grass disease management, grass becomes tough and can even perish. Damaged grass has a direct impact on playability for weeks, even months.

#### **BENEFITS:**

- A complete control over play conditions in the golf course and any other sports field
- Adjust and easier estimate the timing of opening/closing of the course, stadium, and similar facilities (i.e. morning frost, heavy rain on parts of the course etc.)
- Inform members and visitors in advance about the weather and grass conditions in the courses


#### **RECOMMENDED EQUIPMENT AND SUBSCRIPTIONS:**

- METOS® VWS or nMETOS 100
- nMETOS TURF
- Subscriptions:
- Weather forecast
- Turf Grass Disease Models



# miniMETOS










## N-Pilot® 2.0

Portable NDI Measurement



# WorkTrack & WorkTrack Tag

Automatic Tracing of People & Assets



## **SoilGuard**

Portable Soil Moisture, Soil Temperature & Electrical Conductivity Measurement





## **DropSight**

Spray Quality Assessment in Real Time

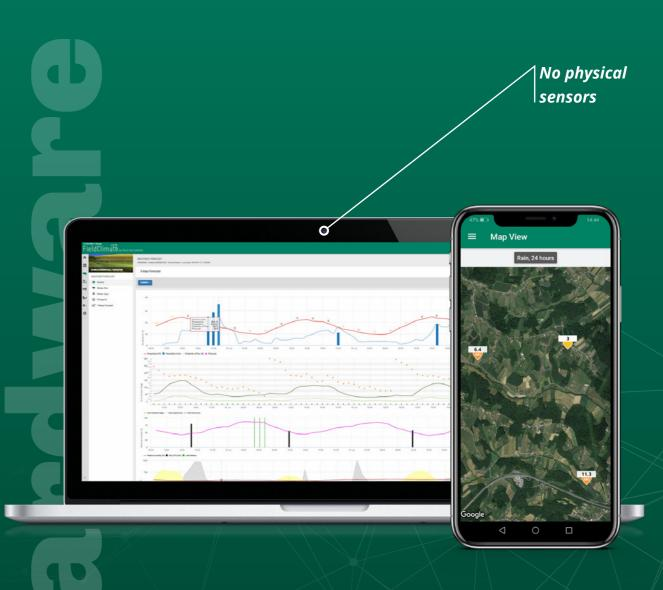


## **METOS® VWS** with Turf Grass Disease Model

21

Knowing the Best Timing For Spraying














WEATHER FORECASTING

DISEASE MODELING

IRRIGATION AUTOMATION







## iMETOS 3.3

## The Flagship Weather Station











IRRIGATION AUTOMATION



## METOS® AOS

Mounted on a Sprayer







IN-FIELD CROP HEALTH WEATHER MONITORING

LTH WORK ING TRACKING



## **TurfClimate**







**FORECASTING** 

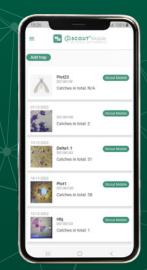
DISEASE MODELING

SATELLITE IMAGERY

**Extend TurfClimate with METOS® Subscriptions** for Weather Forecast, **Disease Models and Satellite Imagery** 

## iSCOUT® Mobile








## Sentinel-2's Satellite Data



- Sentinel-2 satellites monitor every location on Earth at 10 m spatial resolution. In EU you get image every 2-3 days
- Sentinel-2 bands range from optical to shortwave infrared, at least 10 out of 13 **bands** showed sensitivity to crop growth
- From Sentinel-2 bands we compute NDVI and LAI with help of neural network analyses
- LAI is a surrogate for **green biomass**
- LAI is an index of particular interest for productivity as leaf constitutes the main surface available for energy
- LAI can be physically computed as a half the total intercepted leaf area per ground unit







27

## LAI Biomass Analyser



#### **HOW IT WORKS:**

- You provide borders for your Cropzone in TurfClimate'sFarmview
- For this borders, we request Sentinel-2 data using Sinergise's API services (https://bit. ly/30LqmLF) at the backend
- Within few seconds, crop growth status **images and graph** for your field is displayed (derived from Terabytes of optical images)





A Snapshot of the image from 17th of April, 2020 representing Biomass (LAI). In general very low biomass around 2-3 LAI. This image represents the general ability of Biomass images to distinguish different vegetation types within the golf course.





A snapshot of the image from 9th of July, 2020 representing Biomass (LAI). Note the development of the biomass of grass apparent in all sections of the golf club when compared to the image from 17th of April. Note also differences between different grass types. Note also the differences within Driving Range. Violet represents water and buildings.



A detailed overview look over Fairway 6 and 7.

#### **CONCLUSION:**

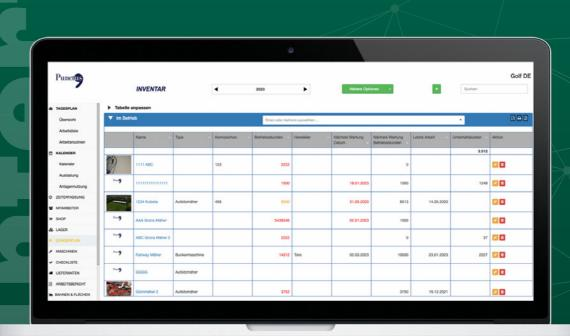
- In general, we can distinguish between different vegetation types using Sentinel-2 services.
- We can monitor vegetation development in time.
- In areas larger than 30x30 m we can distinguish inhomogeneities also within the field.
- However, separate fairways are often too narrow to be monitored by Sentinel-2 with 10m spatial resolution. Higher spatial resolution images recomended, e.g. Planet Lab.

## METOS® Turf Offers State of the **Art Open API Interfaces**

Applicable only for golf course and sports field management

The industry requires open data interfaces to avoid double entries. We offer a series of easy to access API's (Access Point Interfaces) for many applications:

- 1. Interfaces to management software platforms like: Onlink from John Deere, Punctus, Turfkeeper and many more for staff management, task planning, machinery management, inventory control, chemical applications planning, recording and budgeting & expense management etc.
- 2. Automatic Irrigation management with interfaces to the major players here
- 3. Interfaces to Golf Course Webpages for real data display on current and future weather conditions on the course for opening management
- 4. Interfaces to ERP and CRM (Microsoft AZURE, Amazon Web Services, SAP and many more)







# **Eton College**Distinguished partner



### **Golfclub Domat EMS**

Switzerland iMETOS 3.3. station ET Cooperating since 2009



### Vidago Palace

Portugal
4 METOS® stations
Cooperating since 2010



Schloß Frauenthal

### Golfclub Frauenthal

Austria

µMETOS station

Cooperating since 2003



### Kennemer Golf & Country Club

Top Golf Club in Netherlands
7 METOS® stations



### Golfclub Moosburg

Austria

*iMETOS 3.3. station ET Cooperating since 2008* 



### Golfclub Zeewolde

Netherlands

*iMETOS 3.3. and iMETOS ECO D3 Statera Project 2015* 





Dan Dinelli

Superintendent North Shore Country Club Chicago, IL

"It has proved to be an important tool in our integrated pest management program. *Information from the METOS® helped our* timing to scout for disease, insect activity and better irrigation scheduling. It is a powerful tool and the uses and applications are limited to your imagination – that's what makes this tool so exciting!

The \$4,000 cost of the METOS® system can be realized in savings in one day. One of our *Pythium applications, for example, can be* as high as \$6,000. We can use a scientifically developed disease model and be able to more accurately say whether the disease pressure merits spraying. In the past our good feeling may have pushed us to spray. Now, this tool can tell us [information like] it needs to get 5 degrees warmer, or it needs to get 3 degrees hotter for another three hours."

Cale Bigelow

Professor of Horticulture from Turfgrass Science at Purdue University

Anyone who deals with turf knows that proper turf grass management is of key importance to achieve proper playing conditions on every sports course. Cale Bigelow, professor of Horticulture from Turfgrass Science at Purdue University, shared his valuable insights on the topic in one of our METOS® KNOWS webinars. Additionally, Derek Brazda, a former colleague of METOS® USA by Pessl Instruments team, hosted Dr Cale Bigelow in his United we Ag podcast in which they talked about the applied research Dr Bigelow is doing at Purdue Agriculture around turf management. He gave us a glimpse at some of the amazing programs they offer for students interested in agriculture and went through a list of the top myths we've all heard about the proper way to manage and treat turf grass.





The "Statera" project on the Zeewolde golf course started in mid- 2015. The project is a collaboration in the Netherlands between Zeewolde golf course, NL consultants, Pessl Instruments, Lumbricus and Bayer. The project includes new avenues for futureoriented maintenance (Climate Change, Green Deal NL, golfers demand).

Regular maintenance is compared with new modified maintenance on tee, fairway and green. The intervention in water permeability, fertilization timing and irrigation based on current data from a weather station present on the runway already shows positive differences in quality.







# www.metosturf.com

#### CONTACT

431-877-7799 marty.cook@metos.ca





Metos North America A 1290 Border Street Winnipeg, MB R3H OM6 Pessl Instruments GmbH Werksweg 107 8160 Weiz, Austria