





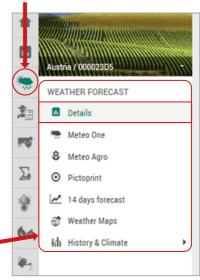
Pessi Instruments GmbH

+43 (0) 3172 5521 orders@metos.at www.metos.at

Choose a station with a Forecast license activated.

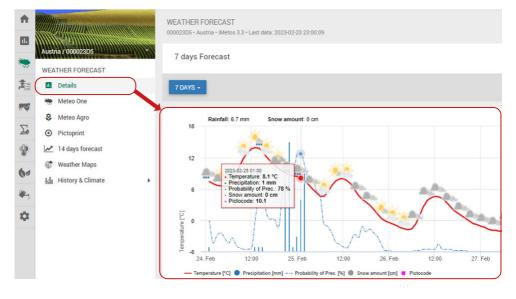
Click on the Forecast icon on the left side of FieldClimate.






Choose the type of Forecast to be displayed.

Detailed 3 or 7 day forecast, update hourly: temperature, precipitation amounts, probability and type, wind speed/gust and direction, leaf wetness, relative humidity, global radiation, sunshine, cloud cover.





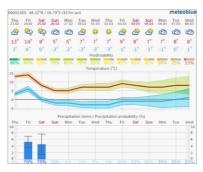
Graphical 3 or 6 hour forecasts



6

14 Day forecast: temperature ranges and precipitation amounts.

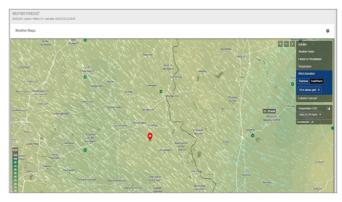






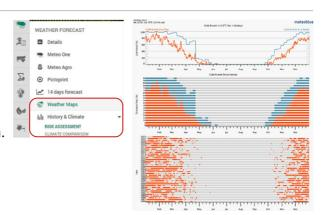
Weather Maps: Satellite, Weather Radar, Clouds & Precipitation, Temperature, Wind Animation, Extreme Forecast



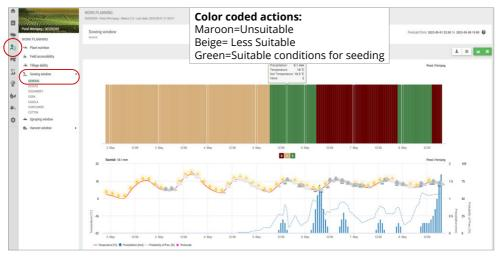


8

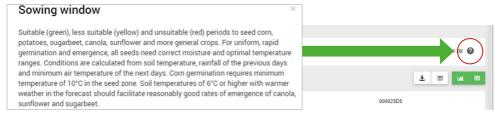
History of weather extremes on field station and long term climate comparison from nearest govt. station.



Included with each Weather Forecast is a set of Work Planning Tools: Plant Nutrition, Field Accessibility, Tillage Ability, **Sowing*** Spraying & Harvest Window.



Use the ? on the far right to provide a description of the Sowing Windows operation.



^{*}For Sowing window to work you need a weather station with precipitation & soil temperature sensors (mandatory). Temperature and wind sensors are also suggested.