

METOS



Technical Catalogue

FEBRUARY 2024 EDITION

www.metos.global



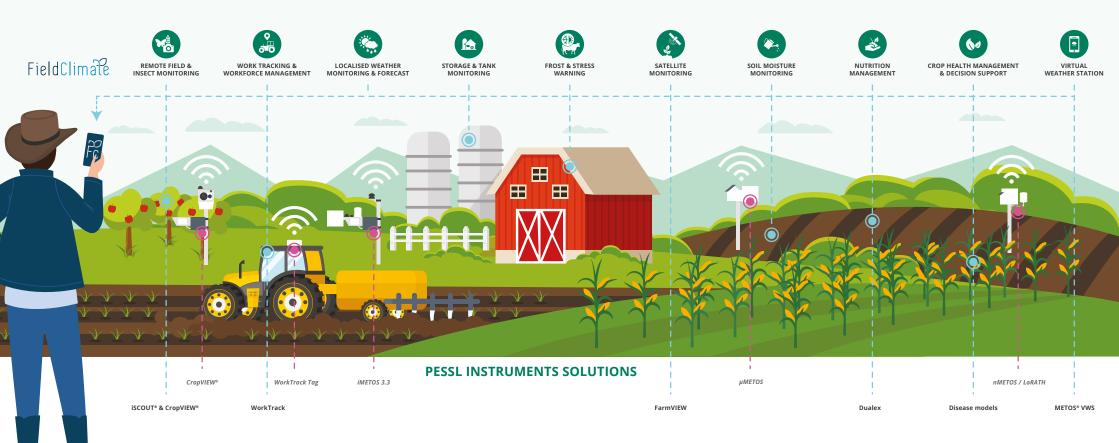
	TOS [®] VWS - Virtual Weather Station niMETOS
ME	TOS [®] Level
ME	TOS [®] FWT
nN	IETOS Frost
nN	IETOS
Lol	RATH
Lol	RAIN
μN	IETOS
iMI	ETOS 3.3
Hy	brid Station Extension
iSC	COUT®
Cro	opVIEW [®]
Wo	orkTrack
Wc	orkTrack Tag
Dro	opSight
Du	alex
N-F	Pilot® 2.0
ME	TOS [®] Storage
Int	erfaces
Wi	nd
Ter	mperature
Soi	l temperature
Lea	af
	ecipitation
Soi	il moisture
Wa	iter
Sno	
Lig	ht
Bai	rometer
Pla	nt

Nested Approach to IoT Agriculture

Agriculture has changed dramatically in the last two decades and fast developing technologies will continue to have a tremendous influence on the farming practices in the years to come. IoT in agriculture is gaining importance since it helps monitor multiple on-farm assets all at once. But how does it work?

The Nested or Holistic approach means connecting many different devices/ solutions that are strategically placed in fields. Pessl Instruments connects all the dots, makes it easier to control your farm and fields, so you don't have to worry about important management decisions being overlooked. This way you avoid unnecessary trips to the field, know exactly what the conditions at any given time are, make timely decision about irrigation, fertilizing, pesticide application, harvesting, and more 24/7 all year round.

For the nested approach to work, you need multiple devices to monitor multiple issues in your field and around your farm; having just one weather station cannot provide enough data to respond to everything your farm needs.



NTRODUCTION

METOS® by Pessl Instruments -

The Revolution of Decision Making for Your Farm

No matter which crop, soil, or part of the world is in question, digital IoT agriculture solutions will reduce guess work and enable data driven decisions for:

- improved quality of your yield •
- enhanced productivity of your team and •
- increased profit of your farm.

At the same time they will help:

- optimize input use (water, energy, fertilizers, chemicals, and workforce),
- reduce the overall impact on the environment. •

Pessl Instruments has been serving growers, researchers and managers in 85 countries for more than 37 years. Customizable digital IoT agriculture hardware and software solutions cover all needs, pain points and challenges that boots on the ground face in their everyday work and we are proud to make the burden of decision making a bit lighter.

METOS® IS APPLICABLE IN MULTIPLE SECTORS



PESSL INSTRUMENTS IN NUMBERS & FACTS



Hardware and Software developers, Researchers

and manufacturing

Turning Information Into Profits. www.metos.global



in Austria



Devices

METOS® VWS - Virtual Weather Station miniMETOS **METOS®** Level **METOS® FWT** nMETOS Frost nMETOS LoRATH LoRAIN µMETOS iMETOS 3.3 **Hybrid Station Extension iSCOUT**® **CropVIEW®** WorkTrack WorkTrack Tag DropSight Dualex N-Pilot[®] 2.0 **METOS®** Storage

METOS® VWS

The perfect entry point to precision agriculture. Use simulated data, calculated by highly reliable meteoblue weather models for any point on earth.

BEST USED FOR:

- Flat terrain monitoring
- No sensors = no maintenance
- Offers the same range of solutions as an actual weather station

SECTORS: Agriculture, landscape, city climate



METOS® VWS -**Virtual Weather Station**

Virtual Stations exist for any point on the earth, for which meteoblue can derive weather data. The data is not the result from an actual METOS[®] station measurement, but consists of simulated data, calculated by highly reliable meteoblue weather models.

In some terrains, such as flatlands, the calculated data is highly accurate with minimal discrepancies to actual values, such as temperature or precipitation. These are the regions where virtual stations prove to be a great asset.



In cases where terrain is more complex or discrepancies from the actual values, we recommend installing a METOS[®] station.

METOS® VWS vs METOS® IOT STATION

	Virtual station	METOS IoT Stations
Variables	Same parameters as iMETOS IMT300 + soil temperature Based on sensor set	
Precision	Limited	High
Availability	Anywhere in the world	Only where the station is installed
Terrain	Not complex terrain	Any terrain
Maintenance	No maintenance	Regular hardware maintenance necessary
Suitability for high value decisions (frost, water management etc.)	Limited	High

Turning Information Into Profits. www.metos.global

Order number: 800005

DATA QUALITY

Air temperature	\mathbf{O}
Relative humidity	\mathbf{O}
Solar radiation	\mathbf{O}
Wind speed	\mathbf{O}
Precipitation	
Leaf wetness	
Soil temperature	\mathbf{Q}

With actual case studies, METOS® VWS is under

VIEW RESULTS ON OUR WEBSITE:



continuous improvements.



MAIN FEATURES

Calculated sensor variables equal to iMETOS IMT300 sensor set: wind speed, solar radiation, soil temperature, air temperature, precipitation, relative humidity and leaf wetness, along with calculated values of ETo, vapor-pressure deficit (VPD) and Delta T. All data and decision support services are accessible online through FieldClimate platform.

THE ADVANTAGES



A perfect entry into precision agriculture with no maintenance cost



Offers the same range of solutions as an actual weather station



Works as a complete decision support service - provides weather forecast, offers disease models and helps with work planning

METOS[®] VWS

miniMETOS

Compact, cost effective, small, quick to install, and designed for deployment where hardware needs to be hidden for aesthetic or operational reasons.


BEST USED FOR:

Irrigation management

• Turf health monitoring

SECTORS:

Landscape (golf, turf, gardening), hydroponics and greenhouses, agriculture, city climate



miniMETOS



miniMETOS

miniMETOS is a combination of most essential sensors for irrigation and stress management. It permanently measures soil temperature & volumetric water content (VWC) with Pessl Instruments Soil Moisture Sensor PI54-D and Watermark (soil moisture tension) in near real-time wherever you want. The installation of a logger can be completely underground (invisible); therefore, it is a perfect installation for golf courses, parks, home & garden, as well as in agriculture where vandalism and theft could be a problem.



The device is battery powered with a lifespan between 6 to 12 months, and provides

actionable data, such as the exact amount of soil moisture and the soil temperature in each inch/cm of the measurement area, to help you plan the irrigation event and to warn you about possible stress points in a timely fashion.

TECHNICAL SPECIFICATIONS

Housing	UV resistant polycarbonate plastic (Protection class IP67)
Dimensions	14.8 cm L x 11.8 cm W x 9.3 cm H
Weight	0.25 kg
Connectivity	NB-IoT NB1 / Cat-M1
Power supply	3.6V high capacity primary battery*
Measuring interval	15 minutes
Logging interval	15 minutes
Communication interval	60 minutes
SENSORS	
PI54-D	see page 118
Watermark	see page 124

Turning Information Into Profits. www.metos.global

*Battery is not included and needs to be ordered separately.

With miniMETOS all the potential issues and stress events can be identified before they occur or become visible.

KEY FEATURES:

Order number: 7000047 (HL7800)

- Permanent measurement of the soil moisture and soil temperature at any of your locations
- Invisible, so it doesn't affect the workers and the aesthetic of location (golf course, park etc.)
- No solar panel needed as long life battery powered based on the latest power harvesting technology
- 6 to 12 months of battery life and quick installation
- Cost-effective and durable
- Prevents possible vandalism



INSTALLATION ON GOLF COURSE

Laying the cable - inserting the sensors in the main turf root zone.



Preparation of the irrigation box for the data logger.



Re-installing the lawn tiles to cover the sensors. 14 days later - "invisible".

Level Monitoring

Compact, cost effective, & quick to install ultrasonic height level monitoring device. Available in multiple variations, based on the application (e.g. monitoring water level height, snow load on roofs, water table level in rice fields, ...).

BEST USED FOR:

- Lakes water level monitoring
- Water tank level monitoring
- Evaporation pan level monitoring
- Irrigation trenches water level measurement
- Increasing building security by monitoring the snow load with snow height measurements
- Prevention, prevision, mitigation and flooding control
- Water table level monitoring and management in rice fields

SECTORS: Agriculture, smart city

METOS® Level



METOS[®] Level is a device incorporating an ultrasonic level sensor to provide a costeffective solution and an early warning system for remotely measuring snow height or water levels under extreme conditions. Monitoring and collecting data in sensitive areas can help to protect people and prevent big damages. The ultrasonic sensor provides non-contact measurements and is characterized by its high level of operating reliability, low energy consumption, fast installation, low maintenance cost and ease of use in the field.



TECHNICAL SPECIFICATIONS

Dimensions	Cap diameter: 110 mm Box diameter: 98 mm Overall height: 110 mm
Weight	152 g (without batteries)
Connectivity	NBIoT and CatM1 (HL7800)
Power supply	2x 3.6V high capacity primary battery*
Measuring interval	every minute
Logging interval	every 15 minutes
Transmission interval	1x per hour
SENSORS	
Measurement distance	up to 3 meters**
Measurement resolution	1 mm
Operating temperature range	-15 °C to +60°C

*Battery is not included and needs to be ordered separately.

**Beam angle is 3° therefore we suggest providing at least 50 cm diameter of flat surface directly underneath when the product is installed at the maximum height of 3 meters. Note: METOS® Level needs to be installed parallel to the flat measured surface.

DIFFERENT APPLICATIONS











Water irrigation trenches



METOS® FWT



METOS[®] FWT is an IoT device designed to monitor the water level depth in flooded rice fields in real time.

The solution supports farmers in the adoption of the Alternate Wetting and Drying (AWD) methodology or similar water-saving techniques. METOS[®] FWT can be a very helpful tool supporting decisions to mitigate risks due to periods of water scarcity.

It is a ultrasonic height level monitoring device applicable in many different situations. The device comes with the top part and the tube needs to be sourced by the client or distributor locally to best fit the clients use case.

TECHNICAL SPECIFICATIONS

	Cap diameter: 110 mm
Dimensions	Box diameter: 98 mm
	Overall height: 110 mm
Weight	152 g (without batteries)
Connectivity	NBIoT and CatM1 (HL7800)
Power supply	2x 3.6V high capacity primary battery*
Measuring interval	every minute
Logging interval	every 15 minutes
Transmission interval	1x per hour
SENSORS	
Ultrasonic distance	1 mm
sensor - Resolution	1 11111
Ultrasonic distance	
sensor - Working	-15 °C to +60°C
temperature	

*Battery is not included and needs to be ordered separately.

A COMPACT SOLUTION FOR YOUR RICE FIELD

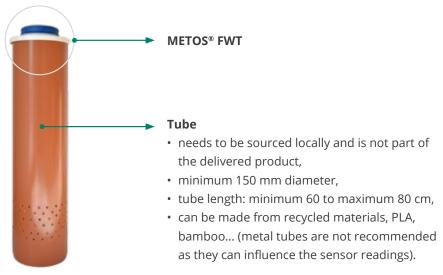


Alternate Wetting and Drying (AWD) is a water-saving technique for rice production. With the low-cost METOS® FWT technology, the manual practice is digitalized and rice growers get real-time continuous monitoring that results in:

• Saved time and money,


Order number: 700248

- · Precise water level monitoring applications,
- Decreased global warming potential thanks to the reduced GHG (methane) emission by healthier roots,
- Data that is automatically stored, sharable and accessible also for extension service field staff for better AWD knowledge transfer and management at the community level.



OPTIONAL MOUNTING KITS

Optimised ring for tubes: *Order number: 600198 / 900262* **Optimised ring for water tanks:** *Order number: 100228*





Outer diameter	172 mm
Hole diameter	100 mm
Total height	23 mm

For irrigation trenches, lakes, irrigation pools: *Order number: 600199 / 900263*



Pole length: 534 mm



nMETOS

Compact, cost effective, small, quick to install, and designed for large-scale deployment everywhere intelligent IoTs are needed.

BEST USED FOR:

- Field operations planning (workforce allocation, spray and irrigation planning)
- Improving plant protection with disease models
- Reducing the risk for animal health problems

SECTORS:

Agriculture, animal welfare, landscape (golf, turf, gardening), hydroponics and greenhouses, city climate, hydrology (county-wide rainfall networks)



nMETOS Frost



Spring frost can be a devastating experience for any farmer - not only can it damage the plants and/or crops in the field, it can completely destroy them. This way, a great deal of hard work, time and effort the farmer puts into planting and nurturing the fields are lost; in the worst case scenarios, it can mean an extreme financial loss as well.

nMETOS FROST is a product that helps you fight against frost damage in your field. It is a simple product made for one specific use case: monitoring dry and wet bulb temperature and informing clients about the risks in real time based on the integrated logic inside the product. Simple to use, next to zero user settings required, easy battery exchange.



TECHNICAL SPECIFICATIONS

Housing	UV resista	UV resistant polycarbonate plastic (Protection class IP65)			
Dimensions	30 x 26 x	8 cm			
Weight	0,6 kg				
Connectivity	NBIOT NB	1 / Cat-M1			
Power supply	2x 3.6V hi	2x 3.6V high capacity primary battery*			
Work modes**					
Measuring interval	5 min	1 min	1 min	1 min	5 min
Logging interval	10 min	5 min	5 min	5 min	10 min
Communication interval	60 min	60 or 15 min when event*** (+/- 0.5 °C)		60 or 15 min when event (+/- 0.5 °C)	60 min
Wet bulb temperature value	lower than -8° C	between -8 °C and up to -6 °C	between -6 °C and up to 4 °C	between 4 °C and up to 8 °C	8 °C and higher
	\rightarrow	\rightarrow	$ \rightarrow$	\rightarrow	
	-8 °	°C -6 °	°C 4	°C 8	°C

nMETOS FROST

Order number: 700252 (HL7800)

nMETOS FROST

Precipitation	×
Wet & Dry Bulb Temperature	✓
Air Temperature & Relative Humidity	×
Volumetric Water Content	×
Soil Temperature	×
Soil Water Tension	×
Leaf Wetness	×
Dew Point	×
VPD	×
Delta T	×

SENSORS

Temperature sensor: DS18B20 Wet bulb Operating temperature range: -55 °C to +125 °C temperature, dry Thermometer error: -10 °C to +85 °C: ±0.3 °C bulb temperature Drift: ±0.2 °C

*Battery is not included and needs to be ordered separately.

Communication interval: every 60 minutes with on-demand event driven additional communication. Measurement, logging and communication interval are fixed. They cannot be changed by the user from the FieldClimate Cloud platform.

***Event: happens, when a wet bulb temperature sensor value changes for 0.5 °C or more between two measurement intervals. Example: when it measures 3.2 °C and it detects 0.5 °C change at 12:03 pm measurement (compared to the previous logging interval at 12:00), data will be uploaded at 12:05 pm.

Additional recommendation:

• We recommend using extra 3 month weather forecast subscription.

Turning Information Into Profits. www.metos.global

ய்

Σ

nMETOS 100, 180, 180SM, 200





nMETOS is the latest generations of weather stations that operates on NB-IoT network and can be connected to any existing NB-IoT/CAT-M/GPRS network. nMETOS can measure rainfall, air and soil temperature, relative humidity, leaf wetness, and soil moisture. All the data is synchronized within FieldClimate.



nMETOS 100, 180, 180SM, 200

nMETOS 100

Order number: 0 700220 (HL7800) 2

nMETOS 180

Order number: 700222 (HL7800)

nMETOS 180SM Order number: 700224 (HL7800) nMETOS 200 Order number: 700228 (HL7800)







	nMETOS	nMETOS	nMETOS	nMETOS
	100	180	180SM	200
Precipitation	~	~	~	~
Wet & Dry Bulb Temperature	×	×	×	×
Air Temperature & Relative Humidity	×	~	~	~
Volumetric Water Content	×	×	~	×
Soil Temperature	×	×	~	×
Soil Water Tension	×	×	~	×
Leaf Wetness	×	calculated	calculated	~
Dew Point	×	calculated	calculated	calculated
VPD	×	calculated	calculated	calculated
Delta T	×	calculated	calculated	calculated

TECHNICAL SPECIFICATIONS

Housing	UV resistant polycarbonate plastic (Protection class IP65)	
Dimensions	22.5 cm L x 17 cm W x 18 cm H	
Weight	1,10 kg	
Connectivity	NB-IoT NB1 / Cat-M1	
Power supply	3.6V high capacity primary battery* with supercap and solar panel	
	DEFAULT	
Measuring interval	5 minutes	
Logging interval	15 minutes	
Communication interval	60 minutes	
SENSORS		
Rain Gauge	Sensitivity: 1 tip per 0.2 mm	
Air Temperature	Operating temperature range: -40 °C to +125 °C	
Air Temperature	Thermometer error -10 °C to +85 °C: +/- 0.3 °C	
Relative humidity	Precision 0 - 80 %: +/- 2 %; Precision 80 - 100 %: +/- 3 %	

Turning Information Into Profits. www.metos.global

*Battery is not included and needs to be ordered separately.

By using proprietary intelligent sensor handling, nMETOS provides additional calculated sensor of:

- Leaf wetness for disease forecast,
- VPD and Delta T for defining crop health and best weather for spraying window,
- Dew point for frost prediction.
- "Frost mode" is enabled from the FieldClimate app.

Turning Information Into Profits. www.metos.global

nMETOS 80, 805M



The nMETOS 80 and nMETOS 80SM product variants are designed for monitoring indoor conditions where the precipitation monitoring is not needed.



nMETOS 80 Order number: 700216 (HL7800)

nMETOS 80, 805M



nMETOS 80SM

Order number: 700218 (HL7800)



TECHNICAL SPECIFICATIONS

Relative humidity	Precision 0 - 80 %: +/- 2 %; Precision 80 - 100 %: +/- 3 %
Air Temperature	Operating temperature range: -40 °C to +125 °C Thermometer error -10 °C to +85 °C: +/- 0.3 °C
SENSORS	
Communication interval	60 minutes
Logging interval	15 minutes
Measuring interval	5 minutes
Power supply	3.6V high capacity primary battery* with supercap and solar panel
Connectivity	NB-IoT NB1 / Cat-M1
Weight	0.25 kg
Dimensions	14.8 cm L x 11.8 cm W x 9.3 cm H
Housing	UV resistant polycarbonate plastic (Protection class IP65)

*Battery is not included and needs to be ordered separately.

	nMETOS 80	nMETOS 80SM
Precipitation	×	×
Air Temperature	✓	✓
Relative Humidity	✓	~
Volumetric Water Content	×	~
Soil Temperature	×	✓
Soil Water Tension	×	✓
Dew Point	calculated	calculated
VPD	calculated	calculated
Delta T	calculated	calculated

Turning Information Into Profits. www.metos.global

By using proprietary intelligent sensor handling, nMETOS provides additional calculated sensors of:

- VPD and Delta T for defining crop health and best weather for spraying window,
- Dew point for frost prediction.



LoRATH, LoRAIN

Compact, cost effective, small, quick to install, and designed for large-scale deployment everywhere intelligent IoTs are needed.

BEST USED FOR:

- Field operations planning (workforce allocation, spray and irrigation planning)
- Improving plant protection with disease models
- Reducing the risk for animal health problems

SECTORS:

Agriculture, animal welfare, landscape (golf, turf, gardening), hydroponics and greenhouses, city climate, hydrology (county-wide rainfall networks)



LoRATH



LoRATH is a new generation of a battery powered IoT data logger that operates on LoRAWAN network. It can be connected to any existing LoRaWAN® network. LoRATH measures air temperature, relative humidity, leaf wetness and soil moisture. All the data is synchronized within FieldClimate. The unit is prepared to be mounted mainly inside (tunnels, greenhouses, indoor applications).



SPECIAL ORDERS ONLY

This product is available on special demand only. Contact your local METOS[®] distributor or contact orders@metos.at for more information.

LoRATH 80

Order number: 700021 (EU 863-870) 700022 (US 902-928) 700023 (AU 915-928) 700024 (RU 864-870) 700025 (AS 920-925))



TECHNICAL SPECIFICATIONS

Relative humidity	Precision 0 - 80 %: +/- 2 %; Precision 80 - 100 %: +/- 3 %
Air Temperature	Operating temperature range: -40 °C to +125 °C Thermometer error -10 °C to +85 °C: +/- 0.3 °C
SENSORS	
Communication interval	15 minutes
Logging interval	15 minutes
Measuring interval	5 minutes
Power supply	Supercapacitor and solar panel
-	AU915-928 and AS920-925
Connectivity	Frequency plans: EU863-870, RU864-870, US902-928,
	LoRaWAN®
Weight	0.25 kg
Dimensions	14.8 cm L x 11.8 cm W x 9.3 cm H
Housing	UV resistant polycarbonate plastic (Protection class IP65)

Turning Information Into Profits. www.metos.global

	LORATH 80
Air Temperature	✓
Relative Humidity	✓
Dew Point	calculated
VPD	calculated
Delta T	calculated

LoRATH product uses LoRaWAN® communictation technology and is by default using the TTN LoRaWAN® network. For any specific LoRaWAN network (other than TTN) the client needs to fill out the order document available at <u>https://metos.global/wp-content/</u> uploads/2022/07/LPWAN-LoRaWAN-order-details-V1.4.pdf

LoRAIN



LoRAIN is a new generations of weather stations that operate on LoRaWAN® network. LoRAIN devices measures rainfall, air and soil temperature, relative humidity, leaf wetness, and soil moisture. All the data is synchronized within FieldClimate.



SPECIAL ORDERS ONLY

This product is available on special demand only. Contact your local METOS® distributor or contact orders@metos.at for more information.

LoRAIN Rain only

Order number: 700000 (EU 863-870) 700001 (US 902-928) 700002 (AU 915-928) 700003 (RU 864-870) 700004 (AS 920-925)



TECHNICAL SPECIFICATIONS

Rain Gauge	Sensitivity: 1 tip per 0.2 mm
SENSORS	
Communication interval	15 minutes
Logging interval	15 minutes
Measuring interval	5 minutes
Power supply	Supercapacitor and solar panel
Connectivity	LoRaWAN [®] Frequency plans: EU863-870, RU864-870, US902-928, AU915-928 and AS920-925
Weight	1,10 kg
Dimensions	22.5 cm L x 17 cm W x 18 cm H
Housing	UV resistant polycarbonate plastic (Protection class IP65)

Turning Information Into Profits. www.metos.global

	LoRAIN Rain only
Precipitation	~

LoRAIN product uses LoRaWAN[®] communictation technology and is by default using the TTN LoRaWAN[®] network. For any specific LoRaWAN network (other than TTN) the client needs to fill out the order document available at <u>https://metos.global/wp-content/</u> uploads/2022/07/LPWAN-LoRaWAN-order-details-V1.4.pdf

Turning Information Into Profits. www.metos.global

μΜΕΤΟΣ

Monitor environmental parameters (rainfall, air temperature and humidity, frost, leaf wetness, solar radiation and wind speed), soil variables (soil moisture and soil temperature), as well as water level, water EC and pH.

BEST USED FOR:

- Soil moisture monitoring and irrigation management
- Improving plant protection with disease models
- Frost monitoring & alarms

SECTORS:

Agriculture, landscape (golf, turf, gardening), city climate

FAMILY MEMBERS: µMETOS variations



 \geq

A mainstream weather station product fulfilling 99% of its users needs. It uses the LPWAN connectivity (NB-IoT NB1/Cat-M1/ GPRS), enabling low power consumption and long-distance connectivity. It supports monitoring of all climate parameters (rain, temperature), soil characteristics (soil moisture, soil temperature, electrical conductivity), water pressure, multisensor SD112 probes etc. Data is consistently measured in 5-minute intervals and sent to the server every 60 minutes (this can be changed to fit the specific needs). For

16

µMETOS



mitigating mobile network connectivity issues, the station stores data of the last few days internally and resends the measured values to the cloud when the mobile network is back online. All the data is synchronized and stored on FieldClimate platform, integrated with all additional services from Pessl Instruments and available for further integrations via API. It supports an external antenna option and has a built-in GPS sensor. For any other non-listed sensor support or special connectivity needs, check with your local sales contact.

TECHNICAL SPECIFICATIONS

Housing	UV resistant polycarbonate plastic (Protection class IP65)		
GPS receiver	Yes		
Dimensions	30 cm L x 16 cm W x 19 cm H		
Weight	1.6 kg		
Connectivity	NB-loT NB1 / Cat-M1 / GPRS		
Battery	Rechargeable 6V, 4.5Ah, Operating range: -35 °C to 80 °C		
Solar panel	Dimensions: 13.5 x 13.5 cm, 2 Watt solar panel		
	DEFAULT	FROST MODE	
Measuring interval	5 minutes	5 minutes	
Logging interval	15 minutes	5 minutes	
Communication interval	60 minutes	5 minutes	

Product Variations

µMETOS	μMETOS	μMETOS
BASE	FROST	90-USW
Order number:	Order number:	Order number:
700035	700036	700267
µMETOS	μMETOS	µMETOS
280-MWS	300-MWS	280-USW
Order number:	Order number:	Order number:
700038	700040	700039

μΜΕΤΟ**S** 200

Order number: 700037

300-USW Order number: 700041

µMETOS

	μΜΕΤΟΣ	μΜΕΤΟS	μΜΕΤΟS	μΜΕΤΟS	μΜΕΤΟS	μΜΕΤΟS	μΜΕΤΟS	μΜΕΤΟS
	BASE	FROST	90-USW	200	280-MWS	300-MWS	280-USW	300-USW
Precipitation	×	×	×	~	~	~	~	~
Wet & Dry Bulb	×	~	×	~	~	~	~	~
Temperature		•	^	×	×	×	×	×
Air Temperature &	×	×	~	~	~	~		
Relative Humidity		^	•	•	•	•	•	•
Leaf Wetness	×	×	×	~	×	~	×	~
Global Radiation	×	×	×	×	~	~	~	~
Wind Speed	×	×	~	×	~	~	~	~
Wind Direction	×	×	~	×	×	×	~	~
Dew Point	×	×	calculated	calculated	calculated	calculated	calculated	calculated
VPD	×	×	calculated	calculated	calculated	calculated	calculated	calculated
Delta T	×	×	calculated	calculated	calculated	calculated	calculated	calculated
ETo	×	×	×	×	calculated	calculated	calculated	calculated

Optional: you can add soil temperature sensors (Aquacheck, Sentek, Watermark, PI54-D). Note that there are limitations how many sensors can be connected. For more details contact your local METOS[®] branch or your dealer.

iMETOS 3.3

iMETOS 3.3 is a special weather station product that supports many (> 600) different sensors. It is a powerful, durable and flexible data logger for all climatic and meteorological conditions or any other type of application users can think of.

BEST USED FOR:

- specific research projects,
- having multiple different sensors on one location,
- common agricultural needs:
- Improving plant protection with disease models,
- Soil moisture monitoring and irrigation management,
- Frost monitoring, alarms etc.

SECTORS:

Agriculture, animal welfare, research, meteorology, hydrology, landscape (golf, turf, gardening), city climate



iMETOS 3.3

10

*

A powerful, durable and flexible data logger for all climatic and meteorological conditions. They offer a complete solution for environmental monitoring, disease models, water management and more. Versatile, with the possibility to configure and connect many different sensors – over 600 sensors to choose from.



TECHNICAL SPECIFICATIONS

TECHNICAE ST	Lenternons			
Sensors layout	1 wind speed, 1 leaf wetness, 1 rain gauge, 1 water-meter (reed), 2 hygroclips (air temperature and relative humidity)			
sensors layout	5 digital inputs: automatic sensor recognition, supporting sensor chains (max. 600 sensors)			
Extension connector	Sentek Drill & Drop or ultrasonic wind sensor or two extra chain connectors – Pessl Instruments bus cable nodes			
GPS receiver	Yes			
Memory	8 MB flash memory			
Internet connectivity	2G, 3G, 4G (LTE class 1, LTE class M)			
Alert	SMS, user configurable via website			
Dimensions without sensors	41 cm L x 13 cm W x 7 cm H			
Weight without sensors	2.2 kg			
Battery	Rechargeable 6V, 4.5Ah, Operating range: -35 °C to 80 °C			
Solar panel	Dimensions: 13.5 x 13.5 cm, 2 W	att solar panel		
	DEFAULT	FROST MODE		
Measuring interval	5 minutes	5 minutes		
Logging interval	15 minutes	10 minutes		
Transmission interval	60 minutes	10 minutes		
	iMETOS 3.3 base unit (no sensors battery 4.5Ah, solar panel, UMTS	included), internet based logger, based, logger, mounting brackets		

Product Variations

с. С

IMETOS

	iMETOS		iMETOS	iMETOS	iMETOS	iMETOS
	IMT	iMETOS	IMT280-	IMT300-	IMT280-	IMT300-
	BASE	IMT200	MWS	MWS	USW	USW
Precipitation	×	~	~	~	~	~
Air Temperature	×	~	~	~	~	~
Relative Humidity	×	~	~	~	~	~
Leaf Wetness	; X	~	×	~	×	~
Global Radiation	×	×	~	~	~	~
Wind Speed	×	×	~	~	~	~
Wind Direction	×	×	×	×	~	~
Dew Point	. x	calculated	calculated	calculated	calculated	calculated
VPD	×	calculated	calculated	calculated	calculated	calculated
Delta T	×	calculated	calculated	calculated	calculated	calculated
ETo	×	×	calculated	calculated	calculated	calculated

IMETOS IMT BASE

Order number: 700120 (LTE RC7620) 700121 (CA LTE HL7688) 700122 (US LTE HL7618RD)

iMETOS IMT200



Order number: 700135 (LTE RC7620) 700136 (CA LTE HL7688) 700137 (US LTE HL7618RD)



iMETOS IMT280-MWS / iMETOS IMT280-USW



Order number *iMETOS IMT280-MWS:* 700140 (LTE RC7620) 700141 (CA LTE HL7688) 700142 (US LTE HL7618RD)

Order number **iMETOS IMT280-USW**: 700145 (LTE RC7620) 700146 (CA LTE HL7688) 700147 (US LTE HL7618RD)

iMETOS IMT300-MWS / iMETOS IMT300-USW



Order number **iMETOS IMT300-MWS:** 700150 (LTE RC7620) 700151 (CA LTE HL7688) 700152 (US LTE HL7618RD)

Order number *iMETOS IMT300-USW:* 700155 (LTE RC7620) 700156 (CA LTE HL7688) 700157 (US LTE HL7618RD)

Weather Station Use

THIS IS WHAT YOU CAN DO:

- Plan the work week based on a localized weather forecast for your operations
- Plan your work day based on the actual rain, temperature data and the daily weather forecast for your field
- Plan your spray program based on disease models and check the quality of spray work online
- Plan your irrigation based on ET-crop and predicted plant water use
- Pass data directly into your management software and Operations Center via automatic interface

Precipitation shown in FieldClimate









Hybrid Station Extension

You can make your physical METOS[®] station a "Hybrid" by extending it with virtual sensors (METOS[®] VWS full set available). The service is available via yearly subscription. The virtual sensors will be added to the chart and table, together with the physical sensors, but properly differentiated. The possible sensors to be added are:

- Air temperature (virtual)
- Relative humidity (virtual)
- Leaf wetness (virtual)
- Precipitation (virtual)
- Wind speed avg (virtual)
- Wind speed gust (virtual)
- Wind direction (virtual)
- Global solar radiation (virtual)
- Soil temperature (virtual)

WHERE VIRTUAL DATA COMES FROM?

- Virtual sensor data quality is the same as our other product METOS[®] VWS (Virtual Weather Station) and comes from the best available weather simulation for the specific location.
- Various weather models are incorporated, which in turn are calculated from data measured by weather stations, observation data from satellites, and a number of other data sources.
- For locations with a nearby weather station, the station's data are automatically used to further improve the quality.
- The precipitation virtual data is updated using radar data (if available) and satellite data is used to update the data for cloud cover and global solar radiation.



KEY FEATURES

- Hybrid station is the perfect solution to expand any physical METOS[®] station at low price.
- Get access to advanced tools like Disease models, ETo.
- Virtual sensors are shown together with the physical sensors, but differentiated.



Camera Products

A remote monitoring system that provides time-lapse images that monitors insect pressure (iSCOUT[®]) and growth of your crops for stage of development, germination, disease issues and size of fruit (CropVIEW[®]).

BEST USED FOR:

- Preventing damage on crops and fields
- Reducing the use of pesticides or insecticides
- Early detection of diseases & insect pressure
- Yield forecast of fruit crops through AI on following crop growth

SECTORS:


Agriculture, animal welfare, research, landscape (golf, turf, gardening)

FAMILY MEMBERS: iSCOUT[®] variations & CropVIEW[®] variations




iSCOUT[®] - AI-Based Insect Scouting

iSCOUT[®] is a combination of hardware and software solutions for remote monitoring of different pest insects. It is an insect trap with integrated electronics and a sticky plate. Due to its low weight, it can be hung anyhwere in the field. The device is self-sufficient, as it is powered by a solar panel and a battery. 10 MP camera takes high-resolution pictures of the sticky plate within the iSCOUT[®] trap. Images are sent via LTE communications to an online platform where they are analyzed and counted by automatic pest detection framework, using AI and self-learning algorithms. All data from camera system and AI software is displayed online, within the FieldClimate. Camera devices (iSCOUT[®] or CropVIEW[®]) can be connected to control unit. Every power unit can also connect the following environmental sensors: rain, temperature and relative humidity (Hygroclip) and leaf wetness.



iSCOUT[®] uses automatic recognition algorithm for recognizing pests.





iSCOUT[®] Bug



iSCOUT[®] Color Trap

TECHNICAL SPECIFICATIONS

Memory	32 MB + 8 GB (for photos)		
Internet connectivity	LTE class 1		
GPS receiver	Yes		
Dimensions of trap housing without control unit	20 cm L x 15.5 cm W x 17 cm	Н	
Weight without control unit	0.93 kg		
Battery	Rechargeable 6V, 12Ah, Operating range: -35 °C to 80 °C		
Solar panel dimensions	17.5 x 17.5 cm, 7.2 Volt, 333 mA		
Camera	10 megapixel camera		
	CONTROL UNIT - SENSORS	CAMERA - PHOTOS	
Measuring interval	15 min	taking photos: selected by the	
Logging interval	30 min	user (1 to max 3 times per day*)	
Transmission interval	60 min	after photo is taken	
	Internet based monitoring de battery, GPRS Logger, GPS se	evice, solar panel, rechargeable ensor	

***Photo taking and transmission:** depending on mobile network type: max 1 photo per day when using the GPRS connectivity and max 3 photos per day when using LTE connectivity. On closed traps it should be set at night (between 23:00 - 3:00).

Camera Control unit base with interface to camera devices and opportunity to connect environmental sensors (not included). Following sensors can be connected: Rain gauge, temperature, relative humidity and leaf wetness.



Control Unit Board

iSCOUT[®] Variations

iSCOUT® PHEROMONE

Designed and developed to catch insects with insect specific pheromone lure (codling moth, european grape berry moth, tomato leafminer and many other species). It includes a metal plate on which sticky paper and a pheromone lure can be applied.

Order number: 700160 (EU LTE HL7692) 700161 (CA LTE HL7688) 700162 (US LTE HL7618RD) 700163 (HL8548)

iSCOUT® BUG

Designed and developed to catch bugs (marmorated stink bug and others). It includes a metal bottom plate with black pyramid wings and has closed side entries. Once the bug enters the trap from the bottom, it is fixed on the plate.

Order number:

700164 (EU LTE HL7692) 700165 (CA LTE HL7688) 700166 (US LTE HL7618RD) 700167 (HL8548)





Turning Information Into Profits. www.metos.global

iscout® Fruit Fly

Designed and developed to catch fruit flies (spotted wing drosophila, olive fruit fly, mediterranean fruit fly and many other species). It includes 3 mm nettings on entries, so that bigger flies (house flies) cannot enter the trap. Tank system for lure and metal plate on which sticky paper is applied are included. To catch and monitor bigger flies, nettings can be removed.

Order number:

700172 (EU LTE HL7692) 700173 (CA LTE HL7688) 700174 (US LTE HL7618RD) 700175 (HL8548)

iSCOUT® COLOR TRAP

Designed and developed to monitor sticky traps of different colors. The device comes with high resolution camera and a holder for a sticky plate.

Catching various insects depends on the color of the plate used:

- blue: flies, leafminers, ...
- yellow: leafminers, western corn rootworm, common pollen beetle, ...
- white: apple sawfly, plum sawfly, plum fruit sawfly, raspberry beetle, ...





Order number: 700168 (EU LTE HL7692) 700169 (CA LTE HL7688) 700170 (US LTE HL7618RD) 700171 (HL8548)

CropVIEW[®] - AI-Based Crop & Growth Monitoring Solution

CropVIEW[®] is an advanced agricultural information system designed to provide real-time insights into your crops and their growth. This innovative solution **captures high-resolution images of farmland, research plots, crop canopies, orchards, and more at regular intervals**. These images are automatically uploaded to FieldClimate, enabling continuous monitoring of crop quality and yield.



The high-resolution photos serve multiple purposes, such as assessing seed germination, tracking the impact of fertilizers and pesticides on crop development, and helping make informed decisions about the presence of diseases or pests that could affect profitability. What sets CropVIEW[®] apart is its seamless and effortless operation. You can view and analyze these images daily over time with no additional effort on your part.

Operating year-round in most climatic zones, CropVIEW[®] is powered by a rechargeable battery and a solar panel, ensuring uninterrupted service. Each power unit also supports a range of environmental sensors, including rain, temperature, relative humidity (Hygroclip), and leaf wetness.

With CropVIEW[®], you gain a powerful tool that not only simplifies crop monitoring but also enhances your ability to make data-driven decisions for better crop management.





Images, taken by CropVIEW[®].

TECHNICAL SPECIFICATIONS

TECHNICAE	SILCHICATIONS	<u> </u>			
Housing	Power supply and sensor support box: 41 cm L x 13 cm W x 7 cm H $$				
GPS receiver	Yes				
Weight without sensors	2.2 kg				
Camera module	Stainless steel base with IP65 box 27 cm L x 17 cm W x 9 cm H, weight: 1.5 kg				
Battery	Rechargeable 6V, 12Ah, Oper	ating range: -35 °C to 80 °C			
Solar panel dimensions	s 17.5 x 17.5 cm, 7.2 Volt, 333 r	nA			
Model/Type	Cortex M4 processor module with integrated Communication model for UMTS/LTE operation				
Camera and optics	MT9J003 10 Mega Pixel 2/3" CMOS sensors - Optics DSL377A-650-F2.8 2/3" Lens with 2.5 mm Focal length and DSL901J-650-F3.0 2/3" Lens with12 mm Focal Length				
Control Unit	Camera Control unit base with interface to camera devices and opportun to connect environmental sensors (not included). Following sensors can connected: Rain gauge, temperature, relative humidity and leaf wetnes				
	CONTROL UNIT - SENSORS	CAMERA - PHOTOS			
Measuring interval	15 min	taking photos: selected by the user			
Logging interval	30 min	(1 to max 3 times per day*)			
Transmission interval	60 min	after photo is taken			

CropVIEW VARIATIONS:

CropVIEW® Panorama 1x 10 MP wide angle lens *Order number:* 700176 (EU LTE HL7692) 700177 (CA LTE HL7688) 700178 (US LTE HL7618RD) 700179 (HL8548) CropVIEW[®] Tele

 One 10 MP tele lens
 2x

 Order number:
 Or

 700180 (EU LTE HL7692)
 70

 700181 (CA LTE HL7688)
 70

 700182 (US LTE HL7618RD)
 70

 700183 (HL8548)
 70

CropVIEW® Dual 2x 10 MP lens - wide angle + tele *Order number:* 700184 (EU LTE HL7692) 700185 (CA LTE HL7688) 700186 (US LTE HL7618RD) 700187 (HL8548)

A tool in FieldClimate enables you to select specific fruits on pictures taken in your orchard or field by a zoom lense in CropVIEW[®]. If you know the precise distance between the camera and crop, you will get a reliable measurement of fruit diameter in mm.

Turning Information Into Profits. www.metos.global

ropVIEW

APPLE ORCHARD USE CASE



Tele lens focusing on a tree and detecting the apples automatically (CropVIEW[®] automatic detection).



Marking auto-detected apples manually and following their growth during the season.

			Fruit growth		
		~~~~~~~~~~~~~~~~~~~~~~~~~~~~~~~~~~~~~~	~		~~
			And the second second		and and an other
	Antrope (sum)				
fait. Time				476140646342	
<b>hats/Time</b> 1623-02-05 12-05-97	Average (non)	e e Ma jaunj	Has (son)	4784496bd63e2 Bianatar (mm)	**
<b>Bata, Yime</b> Hosari 46, 1246, 57 Hosari 66, 1246, 37	Average (mm) In accessories	# m	Han (mm) 40.4455	47844(storting) Bianatar (see) 31.778	Pie 1. 1777 November 1
Rata Tena Rata Tena 1923-01-01 (31-01:37 1923-01-01 (31-01:34 1923-01-01 (31-01:34 1923-01-01 (31-01:34	Auerage (mm) 30.0628000000004 30.3175	* 40 Min (2000) 21:5405 24:477:300000000000	Maa (mas) 40.9455 40.3154	47844945x485x2 Bisanatar (son) 31.2798 31.6658	<b>PS</b> 1, 377750000000000000000000000000000000000

The minimum, maximum and average diameter (in mm) of all selected fruits is shown on a graph, and the exact values in a table.

## VITICULTURE USE CASE



Following the growth of shoots and developing leaves.



*Inflorescence of grapes is clearly seen on the photos.* 

Turning Information Into Profits. www.metos.global


## SERIES OF PICTURES IN MAIZE/WHEAT USE CASE







Different BBCH stages of wheat, for example tillering stages.



Following the uniform emergence and growth of maize daily.

#### With CropVIEW[®] you receive a time lapse of your crop growth. Check the time lapse of maize growth here:

https://youtu.be/V_ZXBSD_7XQ



Turning Information Into Profits. www.metos.global

## WorkTrack

A battery-powered versatile tracking device that is easily mounted on any asset (sprayer, mower, utility vehicles, tractors, carts, ...).

## **BEST USED FOR:**

- Detailed activity report about where, when, and how much an asset has been operational
- Optimisation and enhancement of work and workforce planning
- Knowing current position of all active machines

## **SECTORS:**

Agriculture, landscape (golf courses, parks), city climate

## FAMILY MEMBERS: WorkTrack, WorkTrack Tag



# WorkTrack



With WorkTrack you have your fleet always under full control - you know exactly when your drivers are coming and going.

The WorkTrack agriculture GPS tracking unit combined with the WorkTrack Tags feature allows you the capability of both fleet tracking and asset tracking, to manage your entire farm from equipment to employees.



On our FieldClimate platform, you see your vehicles and implements and have all data stored about where and which operations you have running. Together with your connected METOS[®] weather station, you can see the application of wet or dry fertilizer or chemical as well as any farm delivery, grain transport, over-the-road trucking, seed delivery, and equipment rental on the mobile phone/iPad or desktop. WorkTrack connects all farming equipment automatically and swiftly. Companies that have implemented the WorkTrack have improved their efficiency by 25-30% while decreasing fuel consumption by 15%. Most companies have seen these benefits within their first 30 days of activation.

## **TECHNICAL SPECIFICATIONS**

	LTE CAT M1/NB-IoT/GSM (FMM230) or			
Connectivity	4G LTE Cat 1, GSM (FMC230) or			
	GSM, Quad-band 2G network (FMB230)			
GNSS	GPS, GLONASS, GALILEO, BEIDOU, accuracy < 3m,			
	internal high gain GNSS antenna			
Housing	UV resistant polycarbonate plastic (Protection class IP67)			
Power	(+6+30) V DC via car power plug			
Communicatio	<b>n</b> It uses UDP protocol for data delivery to FieldClimate platform			
Dimensions	72,5 x 73 x 27 mm			

Turning Information Into Profits. www.metos.global

Order number: 700212

## WorkTrack:

- Records a GPS position and speed every 5 seconds and transfers the data every 30 seconds to FieldClimate.
- It is activated with vibration and movement and records the first position when the super capacitor is sufficiently charged.
- The super capacitor can hold charge when connected to a permanent power source (tractor battery).
- In sleep mode the current uptake is below 100µAmp. It can empty a fully charged 75Ah battery within 750 000 hours. When it is connected to a switched-on power source the super capacitor will discharge within 24 hours after being disconnected from power.

#### This is what you get with WorkTrack:

- A detailed activity report about where, when, and how much the machine has been running
- · Current positions of all active machines



WorkTrack used on a golf cart.

# WorkTrack Tag

The new WorkTrack Tag is a low-cost yet fast and easy to use device that connects your machines - to save time, resources, improve productivity and profitability. With WorkTrack Tag together with WorkTrack all your machines will be connected to the FieldClimate. You can track all your tractors, support vehicles and machines all in one place. WorkTrack Tag

WorkTrack Tag comes with real-time views that include:

- GPS Location
- Hours & Mileage
- Location History
- Heading, Speed and more

Together with FieldClimate, we made it easy to monitor all your machines (tractors, support vehicles, fuel trucks, sprayers, and others). By attaching an WorkTrack Tag to whichever machine you like you'll be able to track:

- Maintenance of the device
- Work scheduling
- Fuel Logs and Automated Reporting
- Dispatching
- Movement and prevent theft



The connection between the two is fast and they work together

- to maximise the efficiency of the workforce
- completely transparent fleet tracking

Order number: 100423

WorkTrack tags are automatically recognised by WorkTrack tracker and are transmitted to the FieldClimate.

You mount the WorkTrack on your tractor and each WorkTrack Tag to the device, vehicle or any other machine you want tracking.

## 1 WorkTrack = up to 20 WorkTrack Tags



### Analysers

Analysers are a group of various devices that are used to determine the current state of plant's development, to determine what the plant needs and to help with spraying application management.

#### **BEST USED FOR:**

- measuring spray deposition efficiency
- determinating nitrogen status of plants
- determinating fertilization needs
- plant spraying and protection management

#### **SECTORS:**

Agriculture, research

# **DropSight - Sprayer calibration and deposition management**

DROPSIGHT

DropSight is an easy-to-use, scientifically developed tool for measuring spray deposition efficiency of the formulation on natural plant surfaces. Through the specially designed photographic laboratory (LeafLab), UV fluid (UView) and the DropSight® app for a smartphone, one can stop guessing and make informed decisions based on quantitative measurements of spray deposition.



Turning Information Into Profits. www.metos.global

The DropSight app, combined with LEAFLAB and UVIEW, offer the complete solution to a quantitative analyses of UV tracer deposition levels on leaf surfaces.

LeafLab is a portable, on-site laboratory, purposely developed for plant leaf UV photography with DropSight[®] to quantify the deposition efficiency onto a crop within minutes of application. UV led lightning with wavelength, intensity and uniformity to optimise fluorescence for smartphone photography when using UView tracer, completes the technical specification. The UView fluorescent fluid is recognised by DropSight software and the deposition efficiency is measured and calculated.




Typical DROPSIGHT results

VALUE PROPOSITION

Order number: 500167

- Reduce the risk of poor biological control outcomes due to poor sprayer set up and spray deposition.
- Reduce the risk of unacceptable residue levels due to accumulation and run off resulting from too high volume and/or too large droplet spectrum used.
- Reduce the chemical losses due to run off resulting from excessive spray volumes.
- Reduce the risk of soil and ground water contamination due to excessive spray volumes.
- Evaluate and quantify the risk of drift on neighbouring crops.
- Optimize the use of chemical formulations preventing over- and under application, minimizing crop loss and potential resistance development.
- Optimize the selection and use of adjuvants and additives to improve deposition efficiency.
- Optimize the design of sprayer performance.





# Dualex - Instant non-destructive Nitrate and Clorophyl Measurement

Dualex is a leafclip sensor which measures chlorophyll and polyphenols content of plant leaves. Thanks to a patented technology, this optical sensor allows simple, fast, and non-destructive measurement of chlorophyll, flavanols and anthocyanins in leaves.



#### ACCURATE MEASUREMENT OF CHLOROPHYLL

Chlorophyll plays a vital role in photosynthesis and plant development. Dualex measures the chlorophyll by analyzing the light transmitted through the leaf. The chlorophyll is given in  $\mu$ g/cm² in the range of 5-80  $\mu$ g/cm².

#### UNIQUE LEAFCLIP SENSOR TO MEASURE FLAVONOLS AND ANTHOCYANINS CONTENT IN LEAVES

Flavanols are mainly synthetized after light exposure. As a consequence, they are a good indicator of plant-light interaction history. Dualex measures flavonols and anthocyanins by analyzing the screening effect of flavonols and anthocyanins on chlorophyll fluorescence. Flavonols and anthocyanins content are given in relative absorbance units from 0 to 2.02 for flavonols and 0 to 2.7 for anthocyanins.

#### **NBI®: NITROGEN BALANCE INDEX**

Chlorophyll is often used as an indicator of plant nitrogen status. Several years of research and experimentation showed that polyphenols, specifically flavonols, are also good indicators of nitrogen status of plants.

NBI[®] (Nitrogen Balance Index) combines chlorophyll and flavonols (related to nitrogen/Carbon allocation). It's a nitrogen plant status indicator directly correlated with massic nitrogen content. The NBI[®] is less sensitive to the variations of environmental conditions than the chlorophyll (leaf age, leaf thickness...).

Measuring material	Plant leaves
Measuring system	Transmittance and screening effect on chlorophyll fluorescence
Measurements	Chlorophyll (µg/cm2), Flavonols (index), Anthocyanins (index)
NBI	Nitrogen Balance Index (calculated from Chlorophyll and Flavonols)
Accuracy	5%
Reproducibility	4% (Chlorophyll), 3% (Flavonols, Anthocyanins)
Repeatability	1% (Chlorophyll), 2% (Flavonols, Anthocyanins)
Area measured	19,6 mm ²
Leaf thickness	1.5 mm maximum
Measurement time	<1s
User interface	LCD screen, Sound warning
Positioning	Internal GPS
Relative accuracy	< 2,5 m (CEP, 50%, 24 h static)
Storage capacity	10 000 multiparametric data
Data output	.csv file
Data transfer	USB
Operating temperature	From 5 to 45 °C
Battery	Li-ion rechargeable
Autonomy	6 hours
Total weight	220 g
Size	205 x 65 x55 mm

# N-Pilot[®] 2.0

N-Pilot[®] 2.0 is a portable reflectometer, measuring the nitrogen nutritional status of crops by assessing the plants chlorophyll content and the amount of biomass.

N-Pilot[®] 2.0 provides a nitrogen fertilization recommendation that includes all top-dressings for cereals and the total N-requirement for rape seed after winter.



#### EASY MEASUREMENTS FOR IMMEDIATE RESULTS

Measurements with N-Pilot[®] 2.0 are carried out in 20 seconds while moving through the field.

The ease of use facilitates the assessment of varying nitrogen demand across the field, calculating fertilization requirements accordingly.

A field diagnosis can include multiple N-Pilot[®] 2.0 measurements.

Order number: 500171

#### THE FERTILIZATION ADVICE CONSIDERS THE **FOLLOWING PARAMETERS:**

- Crop variety
- Expected yield
- Growth stage of the crop
- Protein target (grain protein content)

#### **KEY FACTS**

- The diagnosis is fast, reliable and cost effective.
- It provides direct nitrogen fertilization advice in the field.
- Controls and optimizes both yield and protein content.
- There are no subscription fees or any extra costs.
- A robust and autonomous device adapted to the regional specifics.
- It can be used by multiple users.
- Crop varieties are updated regularly by LAT Nitrogen Austria GmbH



Õ

РГ

 $\stackrel{\scriptscriptstyle |}{\simeq}$ 

### **Post-Harvest Monitoring**

Post-harvest monitoring solutions provide real-time data on environmental conditions, ensuring the quality and safety of stored yield.

#### **BEST USED FOR:**

• preventing yield and money losses

• understanding storage conditions (humidity, CO₂ level)

**SECTORS:** Agriculture



# **METOS®** Storage

METOS[®] Storage is a wireless multipurpose electronic device providing automated realtime information. It was designed to collect, analyze and help with understanding storage conditions. It measures the most critical parameters: with CO₂, temperature and relative humidity in real time and where it is needed the most – in the middle of the storage.



Thanks to METOS[®] Storage, you'll always know the conditions in the storage which will help prevent damage/rotting before it occurs. METOS[®] Storage gives you 24/7 information about your storage conditions which leads to fine tuning the environmental conditions inside the storage units. Hot spots are easily detected so you won't have to use as many chemicals to mitigate the issue.

#### **KEY FEATURES:**

- Preventing crop and money losses
- Suitable for any type of storage (bulk or box)
- Precise and specific measurements for quick actions
- Completely wireless
- Easy to use and setup start tomorrow
- Flexible solution for every grower, especially potato

#### **TECHNICAL SPECIFICATIONS**

VERSION 3.0 EC	
Connectivity	LoRaWAN [®] Frequency plans: EU863-870, RU864-870, US902-928, AU915-928 and AS920-925
Power supply	Rechargeable Li-ion 3.6V 4200 mAh battery
Measuring range	CO ₂ : 0 – 40.000 ppm
Temperature	-5°C – +60°C
Humidity	0% – 99% RH
Measuring accuracy	$CO_2 \pm 40$ ppm +5% of the measured value
Temperature	± 0,5°C
Humidity	0% – 90%, ±1.8% RH, 90% – 95%, ± 2.3% RH 95% – 100%, accuracy ± 3% RH
Sensors Types	SCD41 0-40000ppm HYT-221 – temperature sensor TWLM1001 – humidity sensor
Measuring interval	5 minutes
Logging interval	15 minutes
Communication interval	15 minutes

*Important Note: METOS[®] Storage needs to be connected to LoRaWAN[®] network to deliver the data.

LoRaWAN[®] gateway

## SPECIAL ORDERS ONLY

This product is available on special demand only. Contact your local METOS[®] distributor or contact orders@metos.at for more information.

METOS[®] Storage devices come preconfigured to be used with the TTN LoRaWAN[®] network and TTN Application registered under Pessl Instruments account. No provisioning is necessary from the client except the TTN LoRaWAN[®] network coverage at the location of installation. Integrations for other LoRaWAN[®] network providers are charged separately on project basis. The preconfigured TTN indoor gateway can be ordered from us.

82

Turning Information Into Profits. www.metos.global

Storage

METOS®



# Sensors

Interfaces Wind Temperature Soil Temperature Leaf Precipitation Soil Moisture Water Snow Light Barometer Plant

# Chain Node Interface for 3 Pessl Instruments Sensors

This Interface enables the connection of up to 3 PI54-D sensors to a METOS[®] weather station. The Interface can be an External box for iMETOS 3.3 (ECH870EXT).



#### YOU CAN CONNECT:

#### The following Pessl

Instruments sensors:

- Vacuum Tensiometer
- Water Level Sensor
- PI54-D

# Chain Node Interface for 2 Pessl Instruments Sensors & 2 Watermark Sensors & 1 Soil Temperature Sensor

Order number: 600068 / 900051 / 900174

This Interface enables the connection of up to 5 soil sensors to a METOS[®] weather station. It is possible to connect 2 PI54-D sensors, 2 Watermark sensors and 1 soil temperature sensor.

The Interface can be an External box for iMETOS 3.3 (ECH871EXT).

#### YOU CAN CONNECT:

#### Two pieces of the following sensor:

• Watermark sensor

One piece of the following sensor:

• Soil Temperature (WMTEMP)




#### Two pieces of the following Pessl Instruments sensors:

- Vacuum Tensiometer
- Water Level Sensor
- PI54-D


#### CONNECTION TO MOTHERBOARDS

iMETOS 3.3



CONNECTION TO MOTHERBOARDS





# Chain Node Interface for 1 Pessl Instruments Sensor & 4 Watermark Sensors & 1 Soil Temperature Sensor

Order number: 600167 / 900057 / 900175

This Interface enables the connection of up to 6 soil sensors to a METOS[®] weather station. It is possible to connect 1 PI54-D sensor, 4 Watermark sensors and 1 soil temperature sensor.

The Interface can be an External box for iMETOS 3.3 (ECH874EXT).

#### YOU CAN CONNECT:

#### Four pieces of the following sensor:

• Watermark sensor

#### One piece of the following sensor:

• Single Soil Temperature




One piece of the following Pessl Instruments sensors:

- Vacuum Tensiometer
- Water Level Sensor
- PI54-D

#### CONNECTION TO MOTHERBOARDS

iMETOS 3.3






# **Pessl Instruments Ultrasonic Wind Sensor**

Pessl Instruments ultrasonic wind speed sensor is a two-dimensional sonic wind sensor, built specifically for agricultural, forestry, and environmental research applications. It calculates average and maximum (gust) wind speed and direction over 5 minutes interval.

# CONNECTION TO MOTHERBOARDS

μΜΕΤΟΣ

iMETOS 3.3



Order number: "600023 / 900028 (µMetos), 600064 / 900047 (IMT)"

#### **TECHNICAL SPECIFICATIONS**

Output data format	PI-bus
Information transmitted	Vectorial average wind direction, wind run speed and gust
Output rate	1-10 min
Wind module sensitivity	0.15 m/s
Wind module resolution	0.1 m/s
Wind module dynamic	0.5 to 40 m/s
Direction sensitivity	+/-1.5°
Direction resolution	1°
Power supply	3.7V to 6V with supercap
<b>Electrical consumption</b>	0.5 mA Avg
Operating temperature without icing	-20°C to +55°C
Cable	2.5 m / LIYCY
Connection	4 wires for iMETOS 3.3 and reprogramming, 3 wires for $\mu\text{METOS}$
Weight of the head	N/A
Weight of unit assembly	200 g with mounting part
Mounting	Pessl Instruments clamp

*weather station measurement interval needs to be set to 5 minute value

# **Pessl Instruments Wind Speed**

Order number: 600034 / 900040

IM512CD is a cup type anemometer for low cost and long term, accurate wind measurements for all kinds of use. It calculates average wind speed in the specific time period.




#### **TECHNICAL SPECIFICATIONS**


Range	0 to 50 m/s, gust survival 60 m/s
Sensor	12 cm diameter cup wheel assembly, 40 mm diameter hemispherical cups
Turning factor	75 cm
Distance constant (63 % recovery)	2.3 m
Threshold	1.1 m/s
Transducer	Stationary Coil
Transducer output	AC sine wave signal induced by rotating magnet on cup wheel shaft. 100 mVpp at 60 rpm. 6 Vpp at 3600 rpm
Output frequency	1 cycle per cup wheel revolution. 0.75 m/s per Hz

#### **CONNECTION TO MOTHERBOARDS**

iMETOS 3.3

μΜΕΤΟS






# RM Young Wind Monitor

The wind monitor combines wind speed and wind direction. It is constructed of a four-blade helicoid propeller for highly accurate wind speed measurement with integrated wind direction sensor. It measures peak values.



#### **CONNECTION TO MOTHERBOARDS**

iMETOS 3.3



0-100 m/s (224 mph), 0- 360°
Wind Speed: ±0.3 m/s (0.6 mph) or 1% of reading
Wind Direction: ±3 °
-50 to 50 °C
Propeller: 1.0 m/s (2.2 mph)
Vane: 1.1 m/s (2.4 mph)
Wind speed: magnetically induced AC voltage, 3 pulses
per revolution.
1800 rpm (90 Hz) = 8.8 m/s (19.7 mph)
<b>Wind direction:</b> DC voltage from conductive plastic potentiometer – resistance 10K $\Omega$ , linearity 0.25%, life expectancy – 50 million revolutions
Potentiometer excitation: 15 VDC maximum
37 cm (14.6 in) H x 55 cm (21.7 in) L, Propeller: 18 cm (7 in) dia. Mounting: 34 mm (1.34 in) dia. (standard 1 inch pipe)
1.0 kg

# Hygroclip (Air temperature & Relative Humidity)

U R H ш ш


Measures relative humidity and temperature with outstanding accuracy and repeatability. It has an integrated data acquisition and calibration history. Dew point, VPD and delta T calculations available.

#### **CONNECTION TO MOTHERBOARDS**

**iMETOS 3.3** 

μΜΕΤΟΣ





Order number: 600149 / 900074 (IMT), 600148 / 900073 (µMetos; EcoD3)

I LCHNICAL SI	Lettreations
Temperature sensor	PT1000 1/3 Class B
Humidity sensor	ROTRONIC Hygromer [®] IN-1
Accuracy with standard adjustment profile	at 23 °C and 10, 35, 80 % rh ±0.8 % rh / ±0.1 °C
Accuracy with high precision adjustment profile	at 23 °C and 10, 20, 30, 40, 50, 60, 70, 80, 90 % rh ±0.5 % rh / 0.1 °C
Resolution, AirChip3000	Typically 0.02 % rh, 0.01 °C
Long-term stability	< 1 % rh, 0.1 °C / year
Humidity response time t 63	3 seconds
Measurement range	0100 % rh, -100200 °C
Electronics operating range	-50-100 °C and 0-100 % rh
Output signals	Serial port UART
Audit trail & electronic records	FDA 21CFR Part 11 and GAMP compliant
Power supply & consumption	3.2 V / 4 mA
Housing/probe material	Polycarbonate
Filter	Polyethylene insert, polycarbonate cage
Standards	CE-compliant 2007/108/EG

# **Pessl Instrument Air Temperature & Relative Humidity Sensor**

Measures air temperature and relative humidity and is used for low power consuming applications on µMETOS.

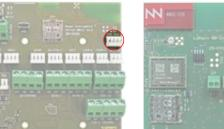
**I2C Bus Considerations:** I2C Bus is sensitive to the electromagnetic waves and can be distorted under certain conditions. On the contrary, Hygroclip is less sensitive. Recommended cable length: no longer than 1 m.




#### **CONNECTION TO MOTHERBOARDS**

μΜΕΤΟΣ

nMETOS/LoRAIN





#### Order number: 600019 / 900026 (µMetos), 600009 / 900021 (LoRain)

Sensor	HYT221
Operating temperature range	-40°C to +125°C
Humidity range	0% to 100% RH
Accuracy	±0.2°C (0°C to +60°C) ±2 % RH at +23 °C (0% to 90% RH)
Operating voltage	2.7V to 5.5V
Digital interface	I ² C, address 0x28 or alternative address
Operating voltage (limit data)	0.3 V to +6 V
Storage conditions	-20 °C to +50 °C

# Pessl Instrument Air Temperature & Relative Humidity Sensor with a longer (5 m) cable


TEMPERA⁻

Measures air temperature and relative humidity with additional calculation of virtual sensors like dew point, VPD and delta T. The sensor is used for low power consuming applications on  $\mu$ METOS.

**Application:** when long distances up to 15 m from the main station are required i.e. in greenhouses in/out, when two or more sensors are needed.

#### **CONNECTION TO MOTHERBOARDS**

μΜΕΤΟΣ



*Order number: 600019 / 900026 (μMetos), 600009 / 900021 (LoRAIN)* 

Sensor	HYT221
Cable lenght	5 m
Operating temperature range	-40°C to +60°C
Humidity range	0% to 100% RH
Accuracy	±0.2°C (0°C to +60°C) ±2 % RH at +23 °C (0% to 90% RH)
Operating voltage	2.7V to 5.5V
Digital interface	RS485 with PI-Bus, insertable in a chain
Operating voltage (limit data)	0.3 V to +6 V
Storage conditions	-20 °C to +50 °C

# **Pessl Instruments Wet and Dry Bulb Temperature**

Two highly reliable and tested PT1000 are built in a waterproof housing. One of them is covered with cotton tissue and wetted with water.



Order number: 600165 / 900134 (iMETOS 3.3), 600071 / 900014 (µMETOS)

# TEMPERATU

#### **TECHNICAL SPECIFICATIONS**


Sensor	PT1000
Supply voltage	4.57-7 V for chain version
Supply current	max. 200 μA
Short circuit protection	Infinite (within supply voltage range)
Short circuit supply curren	t max. 40 mA
Operating temperature range	-30 °C to +60 °C
Accuracy	0.1 °C
Cable length	5 m


#### **CONNECTION TO MOTHERBOARDS**

Order number: 600165 / 900134 Order number: 600164 / 900132

iMETOS 3.3

μΜΕΤΟS





# **Pessl Instruments Soil Temperature**

The Soil Temperature Sensor is a PT1000 in a waterproof stainless-steel housing. The sensor output is a duty-cycle signal.




Order number: 600159 / 900124 (iMETOS 3.3), 600020 / 900027 (μΜΕΤΟS, ECHO)

#### **TECHNICAL SPECIFICATIONS**

Sensor SMT172	Operating temperature range: -30 °C to +75 °C
	Accuracy: ±0.5 °C (-30 °C to +75 °C)
Sensor PT1000	Operating temperature range: -30 °C to +75 °C
Sensor PT1000	Accuracy: ±0.1 °C (-30 °C to +75 °C)
Supply voltage	4.57-7 V
Supply current	max. 200 μA
Short circuit protection	infinite (within supply voltage range)
Short circuit	max. 40 mA
supply current	
Calibration error	max. 0.25 °C (23 °C)
Nonlinearity error	max. 0.2 °C
Supply voltage sensitivity	<b>y</b> max. 0. 1 °C/V
Repeatability	max. 0.2 °C
Long term drift	max. 0.1 °C
Output frequency	1 to 4 kHz
Evaluation	Duty cycle
Cable length	5 m

#### **CONNECTION TO MOTHERBOARDS**

iMETOS 3.3



SOIL TEMPERATUR

# **Pessl Instruments Multiple Soil Temperature**

Order number: 60079/900058 (Sensor chain with box, holder and 3 sensors) / 900227 (Sensor chain with box, holder and 1 sensor) / 900226 (Additional sensor)

SAR19/SAR19M provides soil temperature measurement from several centimeters to 15-meter deep by using the Pessl Instruments sensor BUS. The distance between the sensors can be chosen according to the application, but only up to 10 sensors can be attached to one sensor chain.




#### **TECHNICAL SPECIFICATIONS**

Temperature sensor	DS18B20
Operating temperature range	-55 °C to +125 °C
Supply DC voltage (range	e) 3-5.5 V
Thermometer error -10 °C to +85 °C	±0.3 °C
Drift	±0.2 °C
Data transmission	Rs 485 Digital signal (temperature data sent on demand of METOS® main board)

#### **CONNECTION TO MOTHERBOARDS**

µMETOS

iMETOS 3.3



Turning Information Into Profits. www.metos.global

# **Pessl Instruments Single Soil Temperature**

Order number: 600020 / 900027

WMTEMP is a soil temperature sensor.




#### **TECHNICAL SPECIFICATIONS**


Temperature sensor	DS18B20
Operating temperature range	-55 °C to +125 °C
Supply DC voltage (rang	<b>(e)</b> 3-5.5 V
Thermometer error -10 °C to +85 °C	±0.3 °C
Drift	±0.2 °C
Data transmission	Rs 485 Digital signal (temperature data sent on demand of METOS® main board)

#### **CONNECTION TO MOTHERBOARDS**

iMETOS 3.3

 $\mu \text{METOS}$ 





**INTERFACE** Necessary Interface to connect this sensor with METOS[®]: ECH871EXT, ECH874EXT or ECH871INT, ECH874INT or RFRN09, RFRN12 or WM-BUS

EMPERA⁻

SOI

# **Pessl Instruments Heavy Duty Multiple-temperature Probe**

Multiple-temperature probe is a thermometer, designed to make measurements in extremely harsh conditions like temperature of waste on disposal sites, and chipped wood in storage rooms.

#### **TECHNICAL SPECIFICATIONS**

Operating temperature range	-55 °C to +125 °C	
Supply DC Voltage (range)	3-5.5 V	
Thermometer error -10 °C to +85 °C	+0.3°C	
Drift	±0.2 °C	
Data transmission	Rs 485 Digital signal (temperature data sent on demand of METOS® main board) METOS® checks all sensors every 5 minutes	

#### CONNECTION TO MOTHERBOARDS

iMETOS 3.3





# **Pessl Instruments** Leaf Temperature

IM522CD is a highly accurate leaf temperature sensor. It measures the radiated temperature around the surface of a leaf or a canopy.




#### **TECHNICAL SPECIFICATIONS**

Sensor	PT1000
Accuracy	min. 0.1 °C (-30 °C to +99 °C)
Supply current	max. 200 μA
Short circuit protection	Infinite (within supply voltage range)
Short circuit supply current	max. 40 mA
Operating temperature range	-30 °C to +99 °C
Nonlinearity error	max. 0.2 °C
Supply voltage sensitivity max. 0.1 °C/V	
Repeatability	max. 0.2 °C
Long term drift	max. 0.1 °C
Output frequency	1 to 4 kHz
Duty cycle	0.320 (0 °C), 0.00470 °C
Evaluation	Analog
Cable length	5 m

#### **CONNECTION TO MOTHERBOARDS**

iMETOS 3.3



# **Pessl Instruments IR Temperature**

The infrared temperature sensor infers the temperature from a portion of thermal radiation (blackbody radiation) emitted by the object being measured. It is a non-contact temperature sensor. By measuring the amount of infrared energy emitted by the object and its emissivity, the object 's temperature can be determined. Main use: canopy or leaf temperature measurements.

#### Order number: 600131 / 900066


#### **TECHNICAL SPECIFICATIONS**


0.1 °C
RS 485 PI Sensor Bus
20 mm (dia) x 24 mm
Weather resistant PAS
-40 °C to +85 °C

#### **CONNECTION TO MOTHERBOARDS**

iMETOS 3.3

μΜΕΤΟS





# **Pessl Instruments** Leaf Wetness


The leaf wetness sensor works by measuring the conductivity on a filter paper, which is held between two stainless steel electrodes in a transparent holder. The use of transparent Lucite plastic as a holder reduces the warming up of the sensor when it is exposed to direct sunlight.




#### **CONNECTION TO MOTHERBOARDS**

iMETOS 3.3

μΜΕΤΟS





Order number: 600015 / 900025 (µMETOS / IMT); 600188/900245 (nMETOS - LoRAIN)

#### **TECHNICAL SPECIFICATIONS**

Supply voltage	4.75-5.25 V
Supply current	max. 1500 μA
Short circuit protection	Infinite (within supply voltage range)
Dry / Wet threshold	220-390 kOhm
	Dry: max. 0.4 VDC
Output	Wet: min. VCC-0.4 VDC
Electronic	Totally plastic encapsulated – SMD
Dimensions	42 mm x 78 mm x 15 mm
Cable length	5 m

114

# **Pessl Instruments Rain Gauge**

The mechanic consists of a magnet, which moves past a reed switch and opens or closes the circuit. The double spoon tips left or right and does not lose any water due to a very fast switching mechanics. The resolution with a surface of 200 cm² is 0.2 mm, while the resolution with the 80 cm² is 0.5 mm. Heating for rain gauge can also be included.




#### **CONNECTION TO MOTHERBOARDS**

**iMETOS 3.3** 

µMETOS





#### **TECHNICAL SPECIFICATIONS**

Sensor type	Double tipping bucket rain gauge
Output	Switch signal
Switch	Reed contact, solid state
Sensitivity	1 tip per 0.2 mm or 1 tip per 0.5 mm
Collector surface	200 cm ²
Evaluation	Digital
Maximum rain	12 mm/minute
Dimensions	185 mm diameter x 250 mm H
Accuracy	±5 %

Protect your rain gauge from birds - add bird protection crown. Very easy to install and dismantle.

Order number: 900191



PRECIPITATION

# Pessl Instruments Soil Moisture & Soil Temperature Sensor PI54-D

The PI54-D soil moisture and soil temperature sensor has a larger volume of influence. It determines volumetric water content (VWC) by measuring the dielectric constant of the soil using capacitance technology and soil temperature. It is 10 cm long and thus measures 1 Liter of soil, while high frequency minimizes salinity and textural effects which makes PI54-D accurate in most soils.



#### Order number: 600118 / 900012

SOIL MOISTUR

#### **TECHNICAL SPECIFICATIONS**


Volumetric water content (VWC)	<b>Range:</b> 0–0.57 m³/m³ (0%–57% VWC)
	Resolution: 0.0008 m³/m³ (0.08% VWC) in mineral soils from
	0–0.50 m³/m³ (0%–50% VWC)
	Accuracy: With standard calibration equation, 0.03 m³/m³
	(3% VWC) typical in mineral soils that have solution electrical conductivity <10 dS/m
	NOTE: With soil-specific calibration, $\pm 0.02 \text{ m}^3/\text{m}^3$ ( $\pm 2\%$ VWC) is
	typical in any soil.
Dimensions	16.0 cm (6.3 in) length; 3.3 cm (1.3 in) width; 0.8 cm (0.3 in) height
Prong length	10 cm (3.94 in)
Cable length	5/10 m
Supply voltage	Minimum: 3.6 VDC at 12 mA
(VIN to GND)	Maximum: 15 VDC at 20 mA
Measurement duration	Maximum 10 ms
	10.2% in the coll temperature (range E% to $1.2%$ approx.)
Temperature accuracy	$\pm 0.3^{\circ}$ C in the soil temperature (range -5°C to +25°C approx.)
Output	Digital

#### CONNECTION TO MOTHERBOARDS

µMETOS


iMETOS 3.3







miniMETOS, LoRATH soil, LoRAIN soil



#### INTERFACE

Necessary Interface to connect this sensor with METOS®:

600069 / 900052, 600068 / 900051, 600167 / 900057 or 900173, 900174, 900175


118

nMETOS

# Sentek Drill & Drop and TriSCAN Probe

Sant

Sentek Drill & Drop probe provides the user with great flexibility for precision monitoring of temperature, water, and salinity (Triscan) at multiple depths in a soil profile. Available in five lengths: 10 cm, 30 cm, 60 cm, 90 cm and 120 cm with sensors fixed at every 10 cm increment.



Order number: 600098 / 900104, 600099 / 900106, 600100 / 900107, 600101 / 900108, 600102 /


900109, 600103 / 900110, 600104 / 900111, 600105 / 900112, 600106 / 900113, 600107 / 900114


TECHNICAL SPECIFICATIONS	
Probe lengths	10 cm (4") / 30 cm (12") / 60 cm (24") / 90 cm (36") / 120 cm (48")
Number of sensors	1/3/6/9/12
Outer probe diameter (top-bottom)	24-24.5 mm / 28-29.5 mm / 27-29.5 mm / 26-30 mm / 24.5-29.5 mm
Moisture (VWC) range	Oven dry to saturation
Method	Capacitance based technology
Resolution	Moisture (VWC): 1:10000 Salinity (Triscan) (VIC, Volumetric Ion Content): 1:6000 Temperature: 0.3 °C
Moisture precision	±0.03 % vol.
Temperature accuracy	±2 °C at 25 °C
Operating temperature range	-20 °C to 60 °C

#### CONNECTION TO MOTHERBOARDS

μΜΕΤΟΣ

iMETOS 3.3





Turning Information Into Profits. www.metos.global

#### INTERFACE

Necessary Interface to connect this sensor with METOS[®]: 600150/900105

Turning Information Into Profits. www.metos.global

# **PI-Profile Probe**

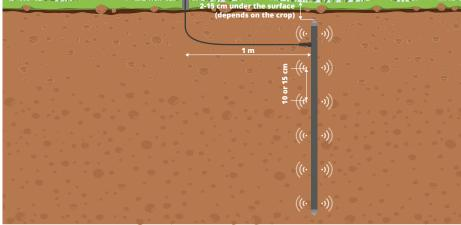
The PI-Profile Probe system is ideal for broad-acre row crops like corn, cotton, alfalfa and soybeans as well as all permanent crops. Due to its special design where the sensor and the cable are trenched below the surface there is no need for annual installation and removal of soil sensors from the field. The sensor comes with a 5-meter cable and watertight rapid connector so the In-field telemetry can be removed only during tillage, seeding or harvest and moved back in after that. Highly scalable with a low total cost of ownership; no annual installation and removal! The PI-Profile Probe is available with 60 cm and 6 sensors (every 10 cm) and with 90 cm and 6 sensors (every 15 cm) which measures volumetric water content and soil temperature in the profile.



#### **TECHNICAL SPECIFICATIONS**

Probe lengths	60 or 90 cm
Probe diameter	25 mm
Number of sensors	6
Separation of sensors	60 cm probe: one sensor every 10 cm 90 cm probe: one sensor every 15 cm
Moisture (VWC) range	Oven dry to saturation
Method	FDR
Resolution	0.01 %
Moisture precision	±0.03 % vol.
Operating temperature range	-20 °C to 60 °C
Temperature resolution	0.2 °C
Cable length	5 m


as Valensking Valensking with no had was highly as highly as highly as highly as highly as highly as highly as



#### Turning Information Into Profits. www.metos.global

#### **CONNECTION TO MOTHERBOARDS**

µMETOS







To connect PI-Profile Probe to the motherboard, you will need **SDI12** interface.

Turning Information Into Profits. www.metos.global

# Irrometer Watermark Soil Moisture Sensor

The Watermark Sensor consists of two concentric electrodes buried in a special reference matrix material that is held in place by a synthetic membrane. The matrix material has been selected to reflect the maximum change of electrical resistance over the growth range of crop production, as well as to neutralize the effect of soil salinity. In operation, soil moisture is constantly being absorbed or released and the electrical resistance between the electrode's changes. This resistance is read and logged by the weather station.

The sensor is manufactured from non-corrosive materials and lasts up to three years.





#### CONNECTION TO MOTHERBOARDS

µMETOS

iMETOS 3.3







#### **TECHNICAL SPECIFICATIONS**

2.2 cm diamatory E cm langth	
2.2 cm diameter x 5 cm length	
Soil water tension correlated with electrical resistance in granular matrix	
0 to 200 kPa	
5 %	
Analog	
3.5 m / 10 m	

#### INTERFACE

Necessary Interface to connect this sensor with METOS®: 600068 / 900051, 600167 / 900057, 900174, 900175

miniMETOS, LoRATH soil, LoRAIN soil



nMETOS

# Irrometer Tensiometer

OIL MOISTURE

The instrument measures soil water tension (or suction). This value represents the energy a plant's root system uses to draw water from the soil. Understanding soil moisture dynamics helps the user make informed irrigation scheduling decisions, resulting in improved yield quantity and quality while reducing water, fertilizer, labor, and energy costs. Available in different lengths: 15 cm, 30 cm, 45 cm, 60 cm and 90 cm.




#### **TECHNICAL SPECIFICATIONS**

Order number: TNS101

Instrument body materials	Butyrate body, ceramic tip, neoprene stopper	
Weight	30 cm weights 0.439 kg. It increases 0.114 kg per 30 cm	
Ceramic tip	White tip – used for most soil types	
Operating suction	0-90 kPa	
Operating temperature range	0 °C to 50 °C	
Reservoir dimensions	Height: 120-130 mm including cap; Diameter: 51-55 mm including cap	
Body tube dimensions	Length: ranges from 15 to 90 cm; Diameter: 22 mm	

#### CONNECTION TO MOTHERBOARDS

μΜΕΤΟΣ



#### INTERFACE

Necessary Interface to connect this sensor with METOS[®]: 600069 / 900052, 600068 / 900051, 600167 / 900057 or 900173, 900174, 900175

# **EC & pH Interface Box** with Display in IP65 Box

The EC500PH EC & pH Interface box is a measuring device with display in IP65 Box to be integrated into any METOS[®] sensor chain interface for continuous EC & pH measurements in water. It is compatible with most industry standard EC & pH sensors. The actual reading can be seen on the display. With the built-in calibration mode, all sensor readings can be calibrated and checked from time to time.

#### Order number: 600025 / 900029

#### **TECHNICAL SPECIFICATIONS**

General information		Display shows actual data by pressing the button. It works with iMETOS 3.3 and $\mu$ METOS.
Cab	ole length	5 m standard, custom cable lengths available upon request



#### **Connection Possibilities**


- 1 EC Sensor (Part.no. EC501)
- 1 pH Sensor (Part.no. PH501)


#### **CONNECTION TO MOTHERBOARDS**

iMETOS 3.3

μΜΕΤΟS







# Pessl Instruments Electrical Conductivity

#### Order number: 600145 / 900032

The conductivity sensor provides a complete self contained measurement. The sensor utilizes a reliable and robust sensor for conductivity measurement and a thermistor for temperature measurement. The sensor is ideal for hydrographical and environmental water monitoring, in agriculture and industrial applications. The durable design ensures suitability for the harshest environment applications.



#### **TECHNICAL SPECIFICATIONS**

Range	0.1 μS/m - 1000 mS/cm
Resolution	0.1 µS/cm
Temperature compensation	Automatic
Probe material	PP
Probe diameter	12 mm
Min. immersion	40 mm

#### INTERFACE

Necessary Interface to connect this sensor with METOS[®]: 600025 / 900029 Interface box with display

# **Pessl Instruments pH Sensor**

Order number: 600144 / 900030

The pH sensor is a reliable and cost-effective sensor for measuring the pH value of various aqueous solutions. The pH scale covers values between 0 and 14.

Acids have pH values between 0 and 6; caustic solutions have pH values between 8 and 14. Value 7 is neutral.



#### **TECHNICAL SPECIFICATIONS**

Range	pH 0.00 to 14.00
Resolution	0.001 pH
Accuracy	±2 % F.S.
Temperature deviation	3 % (range 5 °C to 30 °C)
pH probe	Standard up to 0.1 bar (other types on request), 3 m cable, 2-ring- flow-through (please specify type of application)
pH calibration	2-point with automatic buffer (recognition pH 4.0 and pH 7.0)
Probe material	Glass
Probe diameter	12 mm
Min. immersion	35 mm
Operating temperature range	15 °C to 60 °C
Response time	≤ 90 s

#### INTERFACE

Necessary Interface to connect this sensor with METOS[®]: 600025 / 900029 Interface box with display

# **Pessl Instruments Pressure Switch**

Simple and robust design makes pressure switch suitable for use with compressed air, hydraulic oil, oil emulsions and water. Detection threshold is 0.5 bar (7.25 psi) and switch off is at 0.25 bar (3.62 psi) (other values on demand). The main purpose of this sensor is to control/check the performance of the irrigation system in different types of applications (resistance to high pressure makes it usable also for frost protection system).




#### **TECHNICAL SPECIFICATIONS**


Material	Zinc-plated steel (G 1/4")
Switching function	Open contact, closed contact, changeover
Media	Water, compressed air, hydraulic oil, oil emulsion
Maximum medium temperature	+85 °C
Adjustment ranges	1 to 10 bar (1.4-14 psi), 0-1 bar
Switching frequency	max. 200 /min
Switching pressure difference	10 to 15 %
Switching voltage	Open contact/closed contact 42V max. 2A; Changeover 250 V max. 2A

#### CONNECTION TO MOTHERBOARDS

iMETOS 3.3

μΜΕΤΟΣ





# **Pessl Instruments Water Counter Interfaces**

#### Order number: 600155


These interfaces support most of the water meters used in irrigation with a pulse output.

**SECTORS:** Irrigation management, irrigation consulting, smart irrigation, irrigation tractability and bookkeeping, alarms, and supervision. Used widely in open field crops, hydroponics, and green house.

SW1000 pulse counter (Reed/Rain input)



iMETOS 3.3





# **Pessl Instruments Pipe Pressure (WPS)**


This sensor enables continuous monitoring of the pressure in irrigation pipes (main pipe or sector pipes) and it measures up to 50 bar, so it can be used in all types of irrigation systems (drip irrigation, sprinkler, hydroponics ...). Technical specification of the full scale and resolution can be changed in the benefit of the user.

**SECTORS:** Irrigation monitoring and supervision, identification of pressure loss in the installation.



#### **CONNECTION TO MOTHERBOARDS**

μΜΕΤΟΣ



Range	0 to 500 m of water column
Resolution	10 mbar
Accuracy	0.3 %
Operating temperature range	0 °C to 50 °C
Storage temperature range	-20 °C to 80 °C
Weight	300 g (including cable)
Housing	POM
Diaphragm	Ceramic
Cable sheath	Shielded PVC
Output signal	Voltage
Support	µMETOS Sens 1 and Sens 2
Dimensions gauge shaft	90 x 20 mm (height x diameter)

# **Pessl Instruments** Water Level Sensor


The Water level sensor is an accurate and cost effective submersible water level sensor that can be connected to METOS[®] stations with the precision of 3 mm within the measurement ranges. Sensor has an integrated barometric sensor module to increase precision. Pressure (Measuring) ranges: 0 mWC up to 5 mWC (other distances on request). Special cable is also available.

**SECTORS:** Depth or level measurement in wells and open waters (rivers and lakes) and ground water level measurement.



#### **CONNECTION TO MOTHERBOARDS**

μΜΕΤΟΣ



Order number: 600026 / 900201, 600153

Accuracy according to IEC 60770	Limit point adjustment (nonlinearity, hysteresis and repeatability) within $\pm 3$ % within the measurement ranges
Response time	~ 5 ms
Range	0 to 10 m of water column (other on request)
Resolution	1 mm
Accuracy	0.5 % of maximum water level
Operating temperature range	0 °C to 50 °C
Storage temperature range	-20 °C to 80 °C
Weight	300 g (cable not included)
Housing	Stainless steel 1.4301
Diaphragm	Ceramic
Seals	FKM
Cable sheath	Shielded PVC
Output signal	Analog voltage
Support	PI-bus only at the end of the chain
Dimensions gauge shaft	90 x 38 mm (height x diameter)




# **Pessl Instruments Ultrasonic Snow Height or Water Depth Sensor**

Ultrasonic snow depth sensor is used for non-contact measurements of snow depth and river levels in extreme weather conditions. The sensor is characterized by its high level of operating reliability, low energy consumption, fast installation and ease of use in the field.



#### **CONNECTION TO MOTHERBOARDS**

iMETOS 3.3



#### **TECHNICAL SPECIFICATIONS**

Range	0 to 10 m
Resolution	10 mm
Accuracy	0.5 % (FS)
Measurement principle	Ultrasonic
Temperature measurement range	-40 °C to +60 °C
Digital RS-232 interface	Serial port protocol, distance or snow depth
Power supply	From the input of the METOS [®] , in areas with limited sun extended battery is needed (ord. no. USH8-BATT-EXT).
Ingress protection	IP 66





To connect Snow Depth Sensor to the motherboard, you will need **MOD BUS** interface.

# Pessl Instruments Pyranometer


The IM506D Pyranometer is designed for field measurements of global solar radiation in agricultural, meteorological, and solar energy studies. In clear, unobstructed daylight, the Pessl Instruments pyranometer has favorable results compared to the first class thermopile-type pyranometers, but is priced at just a fraction of the cost.




#### **CONNECTION TO MOTHERBOARDS**

iMETOS 3.3

μΜΕΤΟS





#### **TECHNICAL SPECIFICATIONS**

I E CHINICALE DI	
Sensor	VTB1112H
Calibration	Calibration against Kipp & Zonen CMP3 under daylight. Absolute error max. 5 %, typically 3 %
Stability	2 % drift on 2-year use
Time to measure	10 µs
Temperature dependency	0.15 % per °C
Cosines correction	Sensor corrects up to 80° degrees
Azimuth	1 % error over 360 degree at 45 degree elevation
Operating temperature range	-20 °C to 65 °C
Operating relative humidity range	0 to 100 %
Sensor	Photodiode
Housing	Weatherproof PAS case with acrylic diffuser, stainless steel hardware
Size	35 mm diameter, 45 mm height
Weight	114 g
Evaluation	Pulse Wide Modulation 0-80 % = 0-2000 W/m ²
Spectral range	320-1100 nm

142

# Pessl Instruments PAR Quantum


Photosynthetically Active Radiation (PAR) is typically measured as Photosynthetic Photon Flux Density (PPFD), which has units of quanta (photons) per unit of time per unit of surface. The units most often used are micromoles of quanta per second per square meter (µmol s-1 m-2). Plant scientists, horticulturists, ecologists, and other environmental scientists use MD507D Quantum Sensors to accurately measure this variable.




#### **CONNECTION TO MOTHERBOARDS**

iMETOS 3.3

μΜΕΤΟS





Sensor	EG&G VACTEC VTB1012B
Calibration	Calibration against LI-190SZ under daylight. Absolute difference max. 5 %, typical 3 %
Linearity	Maximum deviation of 1 % up to 3000 W/m ²
Stability	2 % change over a 1-year period
Response time	150 ms
Temperature dependency	0.15 % per °C
Cosines correction	Sensor corrects up to 80° degrees
Azimuth	1 % error over 360 degrees at 45 degree elevation
Operating temperature range	-20 °C to 65 °C
Operating relative humidity range	0 to 100 %
Sensor	Photodiode
Housing	Weatherproof PAS case with acrylic diffuser, stainless steel hardware
Size	35 mm diameter, 45 mm height
Weight	114 g
Evaluation	PWM: 0-80 % duty cycle = 0-20 kJ/m ²

# Pessl Instruments Barometer

.

The Pessl Instruments barometric sensor measures the "absolute air pressure" of the atmosphere on site. It is designed for application of environmental protection, where high accuracy, quick response, long term stability and reliability are required. The instrument is suitable for indoor and outdoor use. A tempered piezoceramic sensor for absolute pressure is used, characterized by its thermal and mechanical stability.

# 

Order number: 600157 / 900163


#### **TECHNICAL SPECIFICATIONS**


Working range	0-1150 mbar
Weight	ca. 50 g
Power supply	5.0 VDC (6 VDC maximum)
Zero offset	0.50 ±0.09 VDC
Power uptake	max. 20 mA
Precision	0.1 % max. Thrift
Temperature range	-40 °C to 125 °C
Measuring type	Serial (RS 485)

#### **CONNECTION TO MOTHERBOARDS**

iMETOS 3.3

μΜΕΤΟΣ





# **Pessl Instruments Dendrometer**

Dendrometers are sensors for continuous measurement of plant growth (changes of the plant diameter). The dendrometer allows us to record the plant parameters using the same time interval as environmental parameters. The data allows the direct assignment of plant responses and stress to environmental influences. Dendrometers are a cost-effective and useful tool for Eco physiological studies.




#### **CONNECTION TO MOTHERBOARDS**

iMETOS 3.3

μΜΕΤΟS





Order number: 100358, 100359, 100361, 100360

#### **TECHNICAL SPECIFICATIONS**

To specify plant size range	Diameter 3-30 cm
Range of the sensor	11 mm
Accuracy	±1.5 μm ±0.12 % (CR1000 Logger)
Resolution	0.2-2.6 μm (dependent on used data logger)
Linearity	1 %
Thermal expansion coefficient of the sensor	<0.1 µm/K
Operating temperature range	-25 to 70 °C
Operating relative humidity range	0 to 100 %

#### INTERFACE

Necessary Interface to connect this sensor with METOS[®]: 600170 / 900205

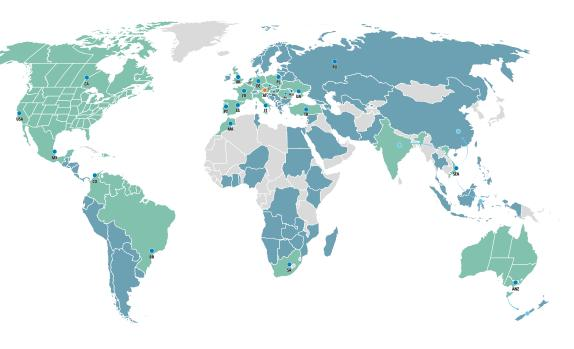
# Where Can You **Find Us?**

#### **HEADQUARTERS**

#### **AUSTRIA**

Pessl Instruments GmbH Werksweg 107 8160 Weiz

Tel.: +43 (0) 3172 5521 Fax: +43 (0) 3172 5521 23 email: office@metos.at



#### **AUSTRALIA & NEW ZEALAND**

Sam Eyres METOS - Australia & NZ +61 0407 534 559 sam.eyres@metos.com.au

#### BRASIL

Luciano Loman METOS Brasil Importação e Exportação Ltda. +55 (11) 3380-1022 / +55 (11) 98350-0003 brasil@metos.at

**CANADA** Guy Ash

METOS Canada Inc. +1 204 229 6139 guy.ash@metos.at

#### **COLOMBIA & LATAM**

Yonathan Rivas METOS Colombia S.A.S. +55 11 97592 9386 yonathan.rivas@metos.at

METOS Magyarország Kft.

+36 30 724 2124

balint.sule@metos.at

#### **FRANCE & BELGIUM**

Erik Bijwaard METOS France SAS +33 6 61 30 04 54 erik.bijwaard@metosfrance.fr

#### MEXICO

HUNGARY Bálint Peter Süle

Enrique Audiffred Agrotecnologia de America +52 452 149 2300 / +52 452 121 6161 enriqueav@agrotamerica.com / contacto@metos.mx

Headquarters Branch offices METOS[®] subsidiaries, affiliates & distributors Distributors

ITALY Federico Fantin Metos Italia Srl +39 327 6738804 federico.fantin@metos.at

#### MOLDOVA

Sergiu Smocinschi iMETOS SRL +37 368 151 515 sergiu.smocinschi@metos.at

#### AGRIPRECISION

POLAND

Marek Wilanowski

+48 733 601 304

Metos Polska Sp. z o.o.

marek.wilanowski@metos.at

MOROCCO Lahsen Ait El Moueddane Agri Precision +212 522 254 900 agriprecision@gmail.com

#### **SPAIN**

Juan Jose Loperfido METOS Iberia SA +34 954 547 222 juanjose.loperfido@metos.at

**TURKEY** Fikriye Berk METOS TR +90 324 221 96 74 info@metos.com.tr

#### SOUTH-EAST ASIA

Sherwin Lee METOS Asia +6016 909 7283 sherwin@metos.asia

UKRAINE Sergey Kovalenko METOS Ukraine, LLC +38 050 494 3422 sergey.kovalenko@metos.at

# aquagrí

NETHERLANDS

**Benedikt Pircher** 

0620374668

PORTUGAL Onno Schaap Aquagri IIM +351 21 466 0773 agriprecision@aquagri.com

benedikt.pircher@metos.at

RUSSIA Dmitry Nikiforov +7 903 141 20 36 dmitry.nikiforov@metos.at

#### UNITED KINGDOM

David Whattoff METOS UK LTD 07752 426006 david.whattoff@metos.at

#### USA Marty Cook Metos USA 431-877-7799 marty.cook@metos.ca

**SOUTH AFRICA** 

152

Gabrielle Redelinghuys METOS SA (Winfield United) +27 79 117 7593 gredelinghuys@winfieldunited.co.za

#### SOUTH ASIA

Puneet Singh METOS South Asia +9198 6665 8383 puneet@metos.asia

If you look for local dealers of countries not listed please refer to our webpage www.metos.global/distributors or contact our headquarters.

#### WWW.METOS.GLOBAL



Values may be changed without prior notice. All rights reserved. Copyright Pessl Instruments GmbH

Pessl Instruments GmbH, Werksweg 107, 8160 Weiz Tel: +43 (0) 3172 5521 · Fax: +43 (0) 3172 5521 23 · Email: office@metos.at